

San Diego County Regional Airport Authority (SDCRAA) Flight Procedure Evaluation ANAC Information Briefing

San Diego International Airport

June 19, 2019

DRAFT Deliberative Document – For Discussion Purposes Only

Agenda

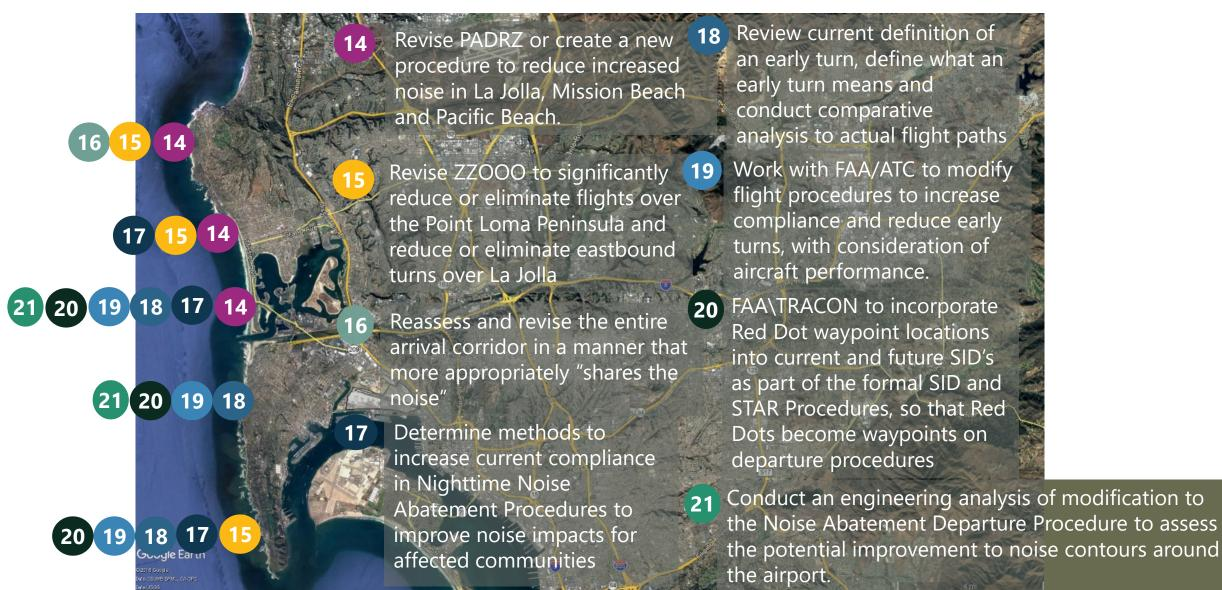
- ANAC Recommendations for Traffic Procedures
- Traffic Procedure Evaluation Overview
- Final Procedure Design Concept Details
- Early Turn and Noise Dot Evaluation
- Requested Actions for Consideration



ANAC Recommendations for Air Traffic Procedures



ANAC Recommendations



ANAC Recommendation Groupings

- Traffic Procedures ANAC 14, 15, 16, 17 and 21
- Early Turns and Noise Dots ANAC 18, 19 and 20



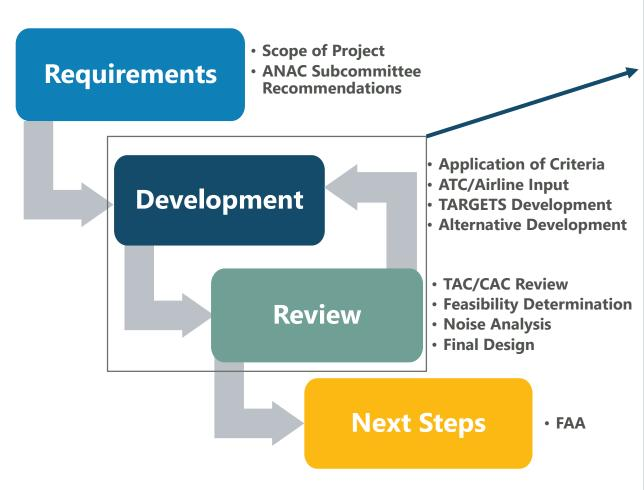


Evaluation Objectives

- Meet ANAC recommendation intent
- Determine feasibility
 - Safe
 - Meet FAA design criteria
 - Comply with FAA ATC Rules, Policies, and Procedures
 - Maintain SDIA airfield capacity
 - Consider FAA mission and goals
- Calculate and assess changes in noise
- Provide consultant recommendations to SDCRAA and ANAC



Evaluation Process





Design concept procedures within parameters that meet intent of ANAC recommendations. If a design is not possible to address a recommendation, reasons will be documented.

Draft

Consider input from TAC on Version 1 designs and adjust where possible. Reasons for input that cannot be accommodated will be documented.

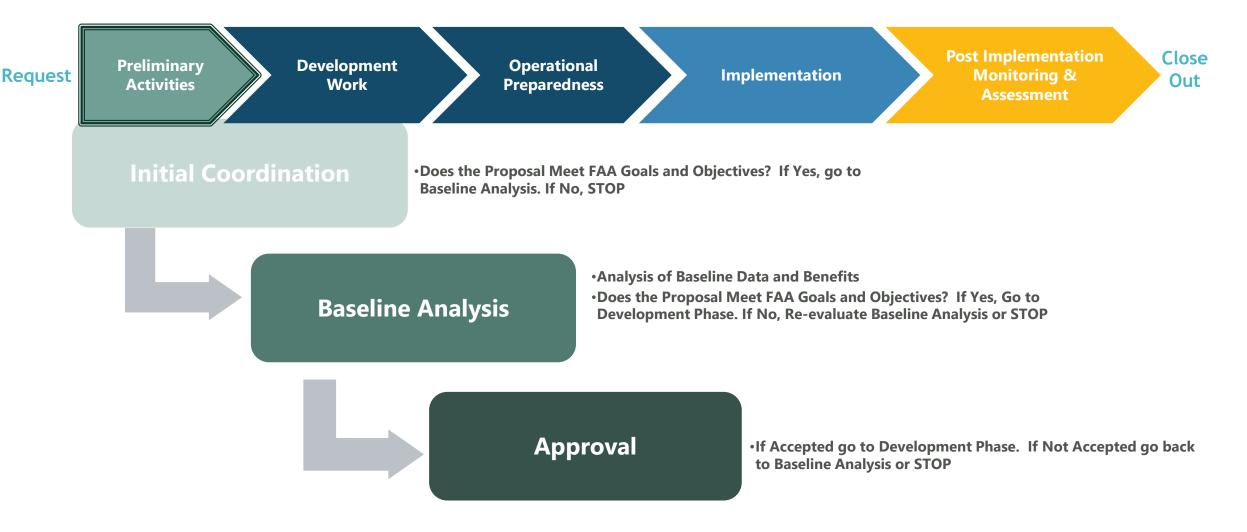
Consider input from CAC and TAC on Version 2 designs and adjust where possible. Reasons for input that cannot be accommodated will be documented.

Noise Results

Calculate noise on Final Version designs and compare with Baseline levels to determine potential change. Review final designs and noise changes with CAC and TAC.



FAA Evaluation Process





Technical and Citizen Advisory Committee Input/Feedback

- Citizen Advisory Committee (CAC)
 - Input on ANAC recommendations and related goals
 - Input on procedure design concepts
- Technical Advisory Committee (TAC)
 - Broader stakeholder group: Airline(s), commuter carrier(s), corporate operator(s) and FAA ATO.
 - Input to confirm procedures are operationally viable and identify potential issues

Input/Feedback Process Summary

- **■**Coordinated with TAC and CAC
 - Conducted 6 meetings related to traffic procedure evaluations
 - Provided responses to comments between Preliminary Draft and Draft phases
- Shared information to the public
 - TAC/CAC meetings open for public to observe
 - Shared all presentations with public on the website (https://www.san.org/Airport-Noise/FAR-Part-150?Entryld=12485)



Design Parameters

- ② Do not change aircraft flight paths over areas exposed to CNEL 65 or higher
- Do not impact safety
- Meet FAA design criteria
- Fit within existing airspace and maintain existing airspace hand-off areas
- ☼ Do not impact capacity of SDIA
- ② Do not move noise to new non-compatible areas

Evaluation Actions

ODid:

- Propose designs compatible with existing air traffic environment
- Gather critical input from CAC and TAC during design process
- Coordinate with FAA ATO staff during concept design process
- Develop information for FAA consideration during the "Preliminary Activities" phase of the FAA Order 7100.41a process, if necessary
- Calculate change in noise levels for specific procedures

Evaluation Actions

XDid not:

- Evaluate recommendations to reduce noise at or higher than CNEL 65 dBA reserved for Part 150 Study
- Propose designs that require FAA waivers
- Propose designs that will negatively impact SDIA capacity
- Conduct all steps in FAA Order 7100.41A
- Evaluate non-SDIA traffic overflights
- Evaluate "restriction" type proposals that require 14 CFR Part 161 study

Potential Affect to CNEL 65

- ① Change to initial departure headings from Runway 27
 - Recommendation 17 Nighttime Noise Abatement Procedure
 - Recommendation 21 Modification to the Noise Abatement Departure Procedure
- © Consultant Recommendation: Evaluate recommended changes under Title 14 Code of Federal Regulations Part 150 Study (14 CFR Part 150 Study) update



Design Concept Evaluation Results Summary

| ANAC Recommendations | Design Concepts Evaluated | 14 CFR Part 150 Process | Final Design Concept |
|---|---------------------------------|----------------------------|-------------------------|
| Recommendation 14 – Departures to the Northwest | 8 | 2 | 2 |
| Recommendation 15 – Departures to the East | 6 | 1 | 3 |
| Recommendation 16 - Arrivals from the Northwest | 6 | 0 | 0 |
| Total | 20 | 3 | 5 |



Final Design Concepts Evaluated

| ANAC Recommendation | Alternative Name |
|----------------------------|--|
| Recommendation 14 | Nighttime Jet Departures to the Northwest – Turn at 1.5 NM |
| Recommendation 14 | Nighttime Jet Departures to the Northwest – Turn at 0.5 NM |
| Recommendation 15 | Nighttime Jet Departures to the East – Turn at 1.5 NM |
| Recommendation 15 | Nighttime Jet Departures to the East – Turn at 0.5 NM |
| Recommendation 15 | Jet Departures to the East (6:30 a.m. to 10:00 p.m.) |
| Recommendation 16 | All Day Jet Arrivals from Northwest |



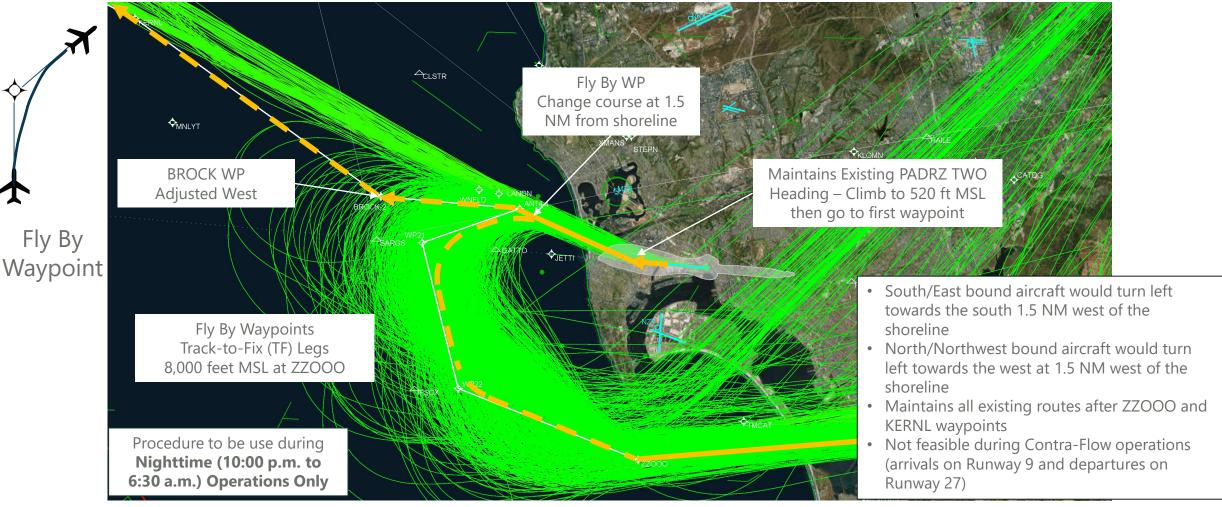
TAC/CAC Input on Final Design Concepts

- Prefer Early Turn restriction (no turns until 1.5 NM from shoreline) is maintained in all designs
 - Did not recommend Nighttime Jet Departures to the Northwest Turn at 0.5 NM
 - Did not recommend Nighttime Jet Departures to the East Turn at 0.5 NM
- Hold nighttime departure procedure design concepts until ANAC Recommendation 17 and 21 are addressed in 14 CFR Part 150 Study





Nighttime Jet Departures to the Northwest and East – Turn at 1.5 NM



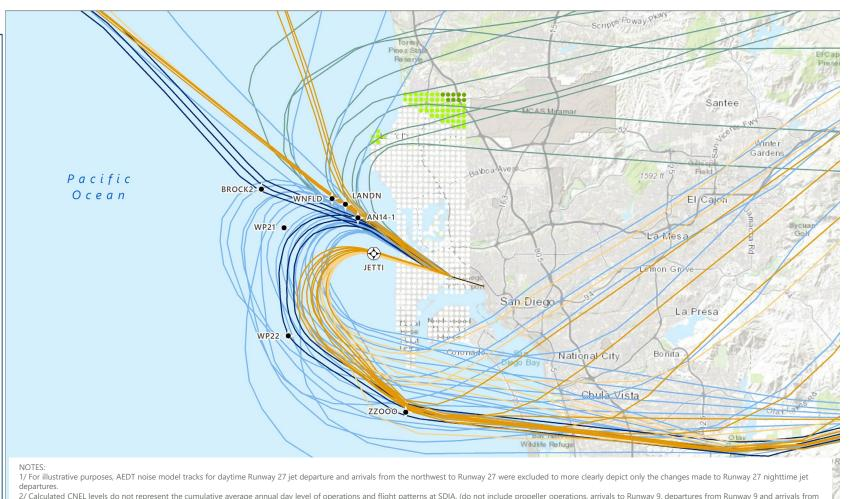
NOTE: White lines connecting waypoint to waypoint may not represent actual flight path flown by aircraft.



DRAFT Deliberative Document – For Discussion Purposes Only

Nighttime Jet Departures to the Northwest and East – Turn at 1.5 NM - AEDT Scenario 1/Baseline Noise Model Tracks and CNEL Changes

LEGEND — SAN Runway 9-27 BASELINE NOISE MODEL TRACKS **RNAV Nighttime Departure Tracks** Conventional Nighttime Departure Tracks SCENARIO 1 NOISE MODEL TRACKS RNAV 10:00pm to 6:30am Departure Tracks Conventional 10:00pm to 6:30am Departure Tracks RNAV 6:30am to 7:00am Departure Tracks Conventional 6:30am to 7:00am Departure Tracks CNEL CHANGE BETWEEN BASELINE TO SCENARIO 1 > = 5.0 dB4.0 to 4.9 dB 3.0 to 3.9 dB 2.0 to 2.9 dB 1.0 to 1.9 dB 0.9 to -0.9 dB -1.0 to -1.9 dB -2.0 to -2.9 dB -3.0 to -3.9 dB -4.0 to -4.9 dB



3/ Calculated CNEL levels include noise energy from modeled RNAV and non-RNAV Runway 27 jet departures and jet arrivals from the northwest to Runway 27 for daytime, evening and nighttime hours.

<= -5.0 dB

the east from the east to Runway 27).

DRAFT Deliberative Document – For Discussion Purposes Only

Nighttime Jet Departures to the Northwest and East – Turn at 1.5 NM – Changes in CNEL – North - UPDATE

1/ Calculated CNEL levels do not represent the cumulative average annual day level of operations El Camino and flight patterns at SDIA. (do not include propeller operations, arrivals to Runway 9, departures Memorial from Runway 9 and arrivals from the east from the east to Runway 27. 2/ Calculated CNEL levels include noise energy from modeled RNAV and non-RNAV Runway 27 jet departures and jet arrivals from the northwest to Runway 27 for daytime, evening and Pacific Ocean La Jolla Memorial Park Conrad Ave airemont N Genesee

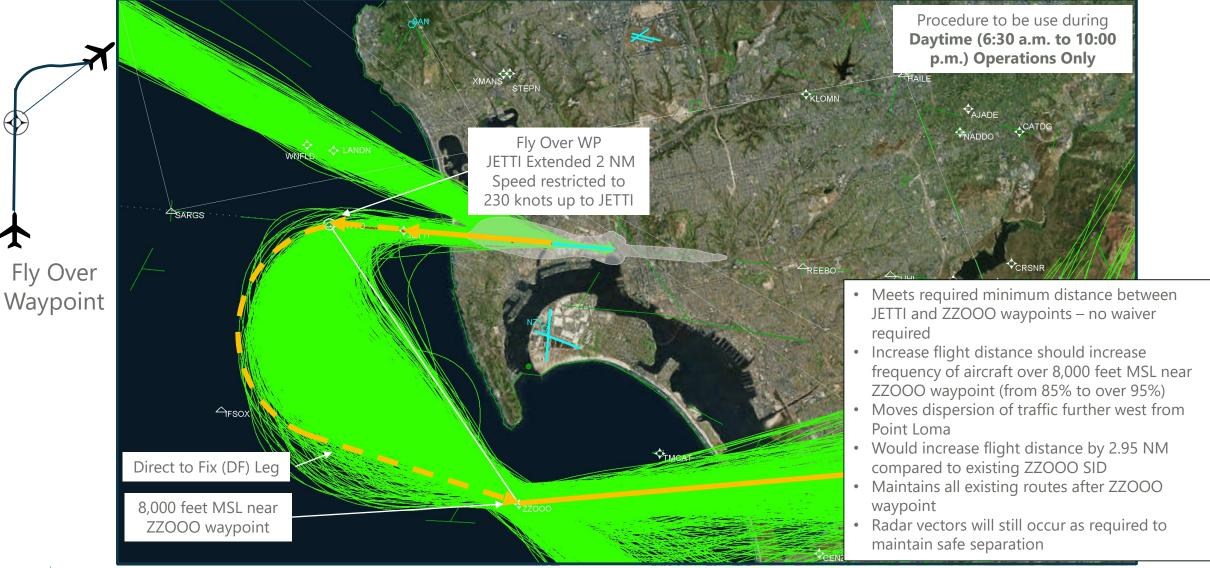
LEGEND

CNEL CHANGE BETWEEN BASELINE TO SCENARIO 1

- >= 5.0 dB
- 4.0 to 4.9 dB
- 9 3.0 to 3.9 dB
- 2.0 to 2.9 dB
- 1.0 to 1.9 dB
 - 0.9 to -0.9 dB
- -1.0 to -1.9 dB
- -2.0 to -2.9 dB
- -3.0 to -3.9 dB
- -4.0 to -4.9 dB
- <= -5.0 dB



Jet Departures to the East (6:30 a.m. to 10:00 p.m.)



DRAFT Deliberative Document – For Discussion Purposes Only

Jet Departures to the East (6:30 a.m. to 10:00 p.m.) **AEDT Alternative/Baseline Noise Model Tracks and CNEL Changes**

LEGEND

SAN Runway 9-27

BASELINE NOISE MODEL TRACKS

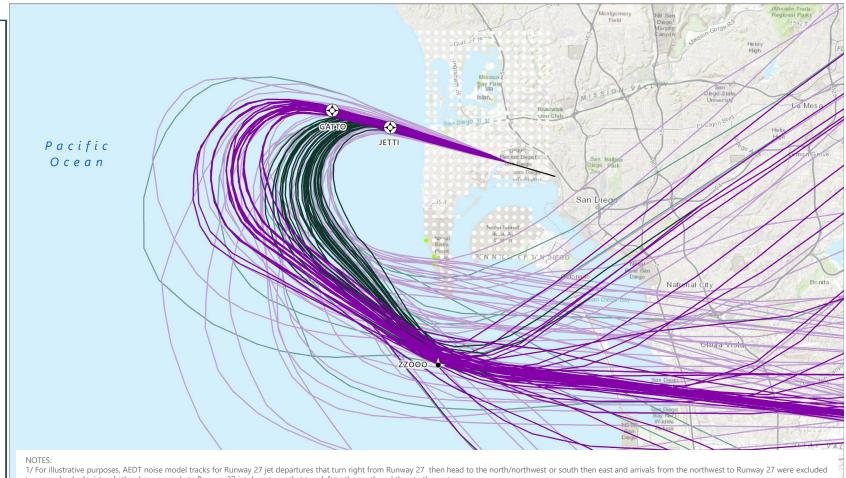
- RNAV Nighttime Departure Tracks
- Conventional Nighttime Departure Tracks

SCENARIO 2 NOISE MODEL TRACKS

- RNAV Nighttime Departure Tracks
- Conventional Nighttime Departure Tracks

CNEL CHANGE BETWEEN BASELINE TO SCENARIO 2

- > = 5.0 dB
- 4.0 to 4.9 dB
- 3.0 to 3.9 dB
- 2.0 to 2.9 dB
- 1.0 to 1.9 dB
 - 0.9 to -0.9 dB
- -1.0 to -1.9 dB
- -2.0 to -2.9 dB
- -3.0 to -3.9 dB
- -4.0 to -4.9 dB
- < = -5.0 dB



to more clearly depict only the changes made to Runway 27 jet departures that turn left to the south and then to the east.

2/ Calculated CNEL levels do not represent the cumulative average annual day level of operations and flight patterns at SDIA. (do not include propeller operations, arrivals to Runway 9, departures from Runway 9 and arrivals from

3/ Calculated CNEL levels include noise energy from modeled RNAV and non-RNAV Runway 27 jet departures and jet arrivals from the northwest to Runway 27 for daytime, evening and nighttime hours.

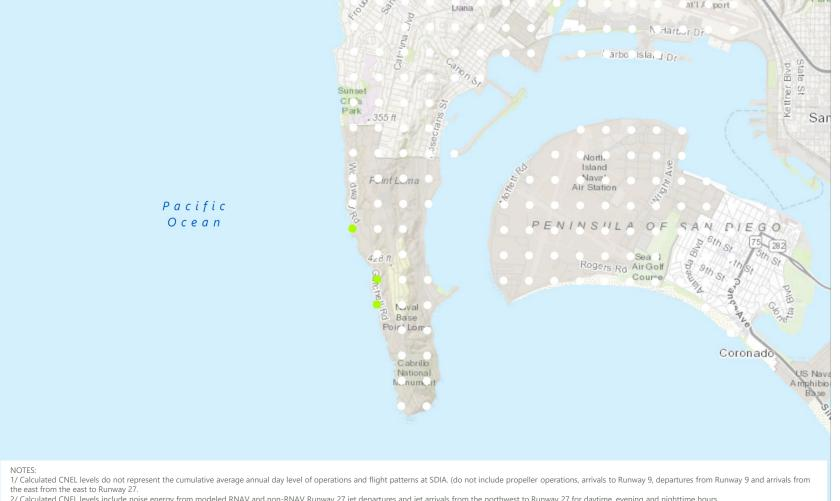


Jet Departures to the East (6:30 a.m. to 10:00 p.m.) - Changes in CNEL - South

LEGEND

CNEL CHANGES BETWEEN BASELINE AND SCENARIO 3

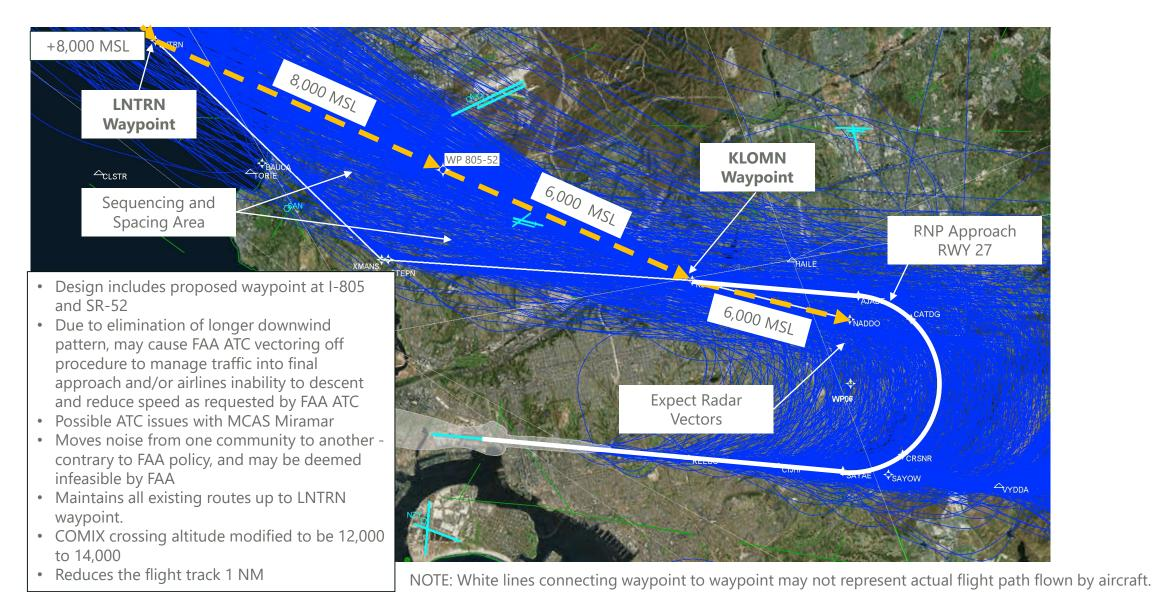
- > = 5.0 dB
- 4.0 to 4.9 dB
- 3.0 to 3.9 dB
- 2.0 to 2.9 dB
- 1.0 to 1.9 dB
 - 0.9 to -0.9 dB
- -1.0 to -1.9 dB
- -2.0 to -2.9 dB
- -3.0 to -3.9 dB
- -4.0 to -4.9 dB
- < = -5.0 dB



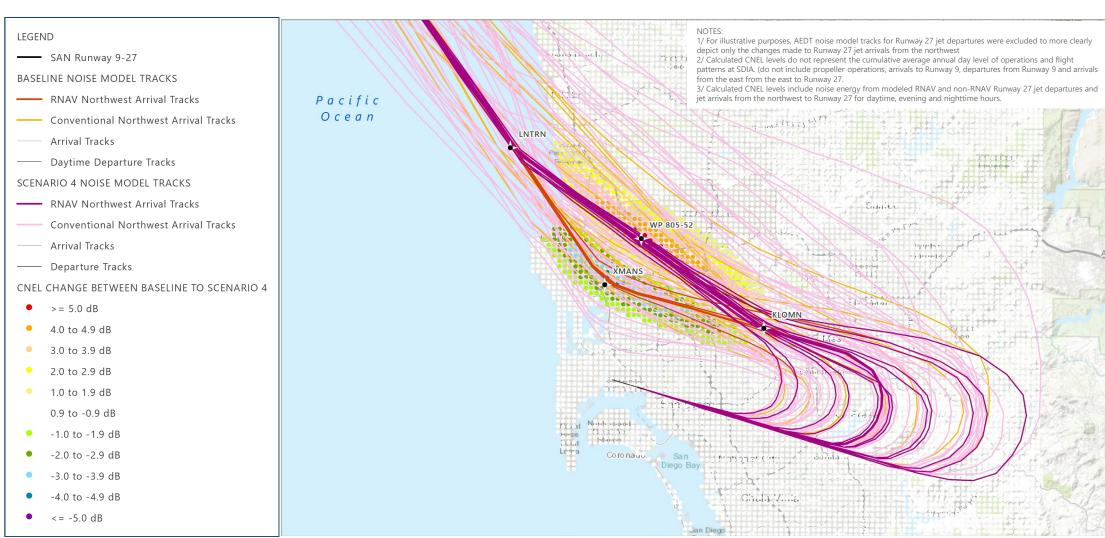
2/ Calculated CNEL levels include noise energy from modeled RNAV and non-RNAV Runway 27 jet departures and jet arrivals from the northwest to Runway 27 for daytime, evening and nighttime hours.



All Day Jet Arrivals from the Northwest



All Day Jet Arrivals from the Northwest – AEDT Alternative/Baseline Noise Model Tracks and CNEL Changes





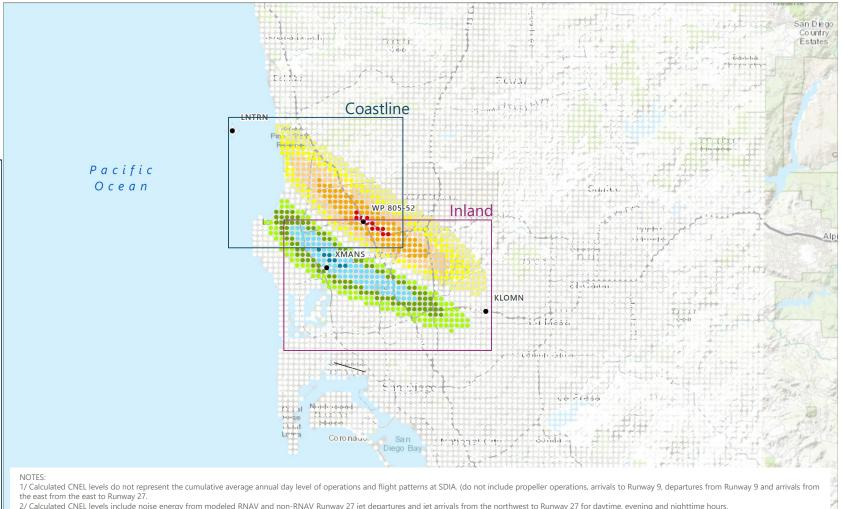
All Day Jet Arrivals from the Northwest – Changes in CNEL



SAN Runway 9-27

CNEL CHANGE BETWEEN BASELINE TO SCENARIO 4

- > = 5.0 dB
- 4.0 to 4.9 dB
- 3.0 to 3.9 dB
- 2.0 to 2.9 dB
- 1.0 to 1.9 dB
 - 0.9 to -0.9 dB
- -1.0 to -1.9 dB
- -2.0 to -2.9 dB
- -3.0 to -3.9 dB
- -4.0 to -4.9 dB
- < = -5.0 dB





2/ Calculated CNEL levels include noise energy from modeled RNAV and non-RNAV Runway 27 jet departures and jet arrivals from the northwest to Runway 27 for daytime, evening and nighttime hours.



All Day Jet Arrivals from the Northwest – Changes in CNEL - Coastline

1/ Calculated CNEL levels do not represent the cumulative average annual day level of

operations and flight patterns at SDIA. (do not include propeller operations, arrivals to

Runway 9, departures from Runway 9 and arrivals from the east to Runway 27. 2/ Calculated CNEL levels include noise energy from modeled RNAV and non-RNAV Runway 27 jet departures and jet arrivals from the northwest to Runway 27 for daytime, evening and nighttime hours. Pacific Ocean La Jolla

Torrey

Pin Sta

LEGEND

CNEL CHANGE BETWEEN BASELINE TO SCENARIO 4

- >= 5.0 dB
- 4.0 to 4.9 dB
- 9 3.0 to 3.9 dB
- 2.0 to 2.9 dB
- 1.0 to 1.9 dB
 - 0.9 to -0.9 dB
- -1.0 to -1.9 dB
- -2.0 to -2.9 dB
- -3.0 to -3.9 dB
- -4.0 to -4.9 dB
- <= -5.0 dB

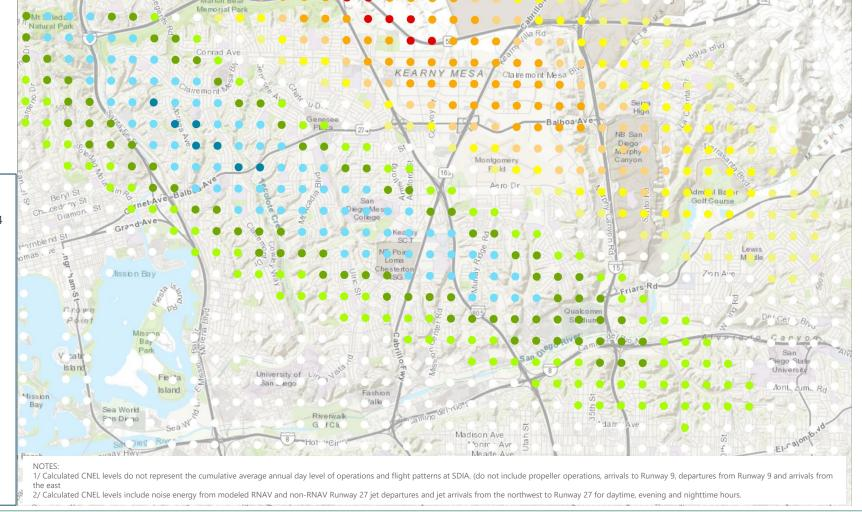


All Day Jet Arrivals from the Northwest – Changes in CNEL - Inland

LEGEND

CNEL CHANGE BETWEEN BASELINE TO SCENARIO 4

- >= 5.0 dB
- 4.0 to 4.9 dB
- 3.0 to 3.9 dB
- 2.0 to 2.9 dB
- 1.0 to 1.9 dB
 - 0.9 to -0.9 dB
- -1.0 to -1.9 dB
- -2.0 to -2.9 dB
- -3.0 to -3.9 dB
- -4.0 to -4.9 dB
- <= -5.0 dB





Consultant Recommendations

- Evaluate Nighttime Noise Abatement Departure changes (ANAC 17 and 21) under 14 CFR Part 150 Study update
- Oblight time departure procedure design concept for ANAC 14 and 15 until ANAC 17 and 21 are addressed in 14 CFR Part 150 Study
- Proceed forward with the Jet Departures to the East (6:30 a.m. to 10:00 p.m.) design concept
- © Do <u>not</u> proceed forward with the All Day Jet Arrivals from the Northwest design concept



Early Turn and Noise Dot Evaluation

- **Recommendation 18** *Early Turn* 3rd Party review and definition of "Early Turn"
- **Recommendation 19** *Early Turn* Modify flight procedures to increase compliance and reduce early turns
- **Recommendation 20** *Noise Dots* Incorporate Red Dot waypoint locations into current and future SID's as part of the formal SID and STAR Procedures
- **Status**: Consultant Team completed findings report and was distributed to TAC and CAC members and posted at the website on March 21, 2019

ANAC Recommendation 18 (Early Turns)

■ ANAC Recommendation: Review current definition of an early turn, define what an early turn means and conduct comparative analysis to actual flight paths

Consultant Finding:

- Runway 27 jet departures or missed approaches that are vectored off an initial departure heading prior to 1.5 nautical miles west of the shoreline or those aircraft routed back (south and east bound) over residential areas of Point Loma north of Fort Rosecrans National Cemetery, with the exception of aircraft vectored off course to ensure safe separation.
- The Authority's methodology to identify early turns is appropriate based on independent definition of early turns, but should include missed approaches in Ricondo & Associates, Inc., March 2019 (early turn violation example paths). the evaluation.





ANAC Recommendation 19 (Early Turns)

- **ANAC Recommendation**: Work with FAA/ATC to modify flight procedures to increase compliance and reduce early turns, with consideration of aircraft performance.
- **Consultant Finding**: The consultant reviewed all published departure procedures and concluded the designs comply with the early turn restriction. The early turn violations reported by the Authority to ANAC serve as evidence the existing procedures as defined increase compliance with early turn restrictions. In addition, the intent of this recommendation (to modify procedures to increase compliance) is met through the design evaluation efforts related to Recommendations 14 and 15.

Note: FAA air traffic control manages a very dynamic environment close to and several miles away from SDIA. They direct flights to address weather, safe separation, sequencing and/or operational efficiency issues present at the time an air traffic controller takes action. In many cases, management actions are related to traffic interaction several miles away from SDIA. Procedure designs cannot address every situation that requires speed or heading directions issued by a controller.

Early Turns by Year

| YEAR | Early Turns | % Change |
|------|----------------|-------------|
| 2013 | 829 | |
| 2014 | 1,105 | 33 |
| 2015 | 1,293 | 17 |
| 2016 | 776 | (40) |
| 2017 | 420 | (46) |
| 2018 | 269 | (36) |
| 2019 | 125* | |

^{*}Through March 31, 2019

ZZOOO RNAV SID implemented November 2016 and PADRZ RNAV SID implemented January 2017 SOURCE: San Diego County Regional Airport Authority, April 2019.

RNAV Use – May-December 2017

| Runway 27 RNAV SIDs | Use (%) |
|---------------------|---------|
| ZZOOO RNAV | 81% |
| PADRZ RNAV | 96% |

SOURCE: Ricondo & Associates, Inc., April 2019 (based on SDCRAA ANOMS radar data from May 2017 to December 2017 and maintaining RNAV path until ZZOOO or WNFLD waypoints).



ANAC Recommendation 20 (Noise Dots)

- ANAC Recommendation: FAA\TRACON to incorporate Red Dot waypoint locations into current and future SID's as part of the formal SID and STAR Procedures, so that Red Dots become waypoints on departure procedures and data is collected on waypoints.
- Consultant Finding: Incorporating noise dots as waypoints in existing or proposed SIDs is not feasible. The current Area Navigation (RNAV) departures comply with the early-turn restrictions. The focus should be to work with FAA on keeping aircraft on the RNAV departure procedures. An alternative concept to move Noise Dots #3 and #4 south of Point Loma was considered, but most likely will not be feasible based on preliminary feedback from FAA.



SOURCE: Esri, HERE, DeLorme, USGS, Intermap, INCREMENT P, NRCan, Esri Japan, METI, Esri China (Hong Kong), Esri Korea, Esri (Thailand), Mapmylndia, NGCC, OpenStreetMap Contributors, and the GIS User Community, August 2018 (basemap); San Diego County Regional Airport Authority ANOMS data, 2018 (FAA noise dots); ESRI Data, 2010 (Airports); National Flight Data Center (NFDC), October 2018 (waypoint); Ricondo & Associates, Inc., October 2018 (alternatives).





Requested Actions for Consideration

- Nighttime Jet Departures to the Northwest and East (ANAC 14 and 15)
 - Hold nighttime departure design for ANAC 14 and 15 from further consideration until ANAC 17 and 21 are addressed
- Jet Departures to the East (6:30 a.m. to 10:00 p.m.) (ANAC 15)
 - Proceed forward for further consideration
- Noise Dot Location (ANAC 20)
 - Proceed forward with Noise Dot #4 and #5 relocation for further consideration