

San Diego International Airport East County Working Group - Aircraft Noise Concerns

Meeting #1

Agenda

- Introductions
- Meeting Objective
- East County Working Group
- Overview of Air Traffic Evaluation
 - Air Traffic Evaluation Objective
 - Air Traffic Evaluation Process Overview
 - FAA Process Overview
- Understanding East County Concerns related to Aircraft Noise and Overflights
 - Historic and existing SDIA arrival traffic patterns over East County
 - Existing published flight procedures
 - Future air traffic environment changes
 - Workgroup concerns
- Next Steps



Introductions

- **East County Working Group Facilitator**
 - Ms. Heidi Gantwerk
- San Diego County Regional Airport Authority (Airport Authority)
 - Owns and operates the airport
 - Main Contact: Ms. Sjohnna Knack, Program Manager
- Flight Procedure Analysis Consultant Team
 - Project Lead: Mr. Stephen Smith
 - Ricondo & Associates, Inc.
- **East County Working Group Members**



Meeting Objective

- Understand role of the East County Working Group
- Confirm intent and expectations of the Air Traffic Evaluation effort
- Educate members on overall SDIA arrival traffic patterns
- Discover overall noise concerns/issues from working group





East County Working Group

- Purpose:
 - Inform Authority of SDIA aircraft noise concern/issues for East County
 - Provide input to Authority on potential noise abatement recommendations
- Members selected to allow for fair representation of East County communities



Member Responsibilities

- Attend every meeting.
- Come to meeting with an open mind.
- Represent your community in a professional and respectful manner.
- Respect other committee members views and opinions.
- ? Ask questions as a means to reach a better understanding on a topic.
- Provide meaningful input.



Meeting Conduct and Logistics

- Operated on a consensus basis
- © Conducted in a professional and respectful manner
- Second Facilitated by an experienced meeting facilitator
 - Stay on agenda
 - Be sensitive to meeting time
 - Let every committee member share their thoughts
- Meetings will be open to the public to observe
- Statements to the press can only represent the individual not the committee



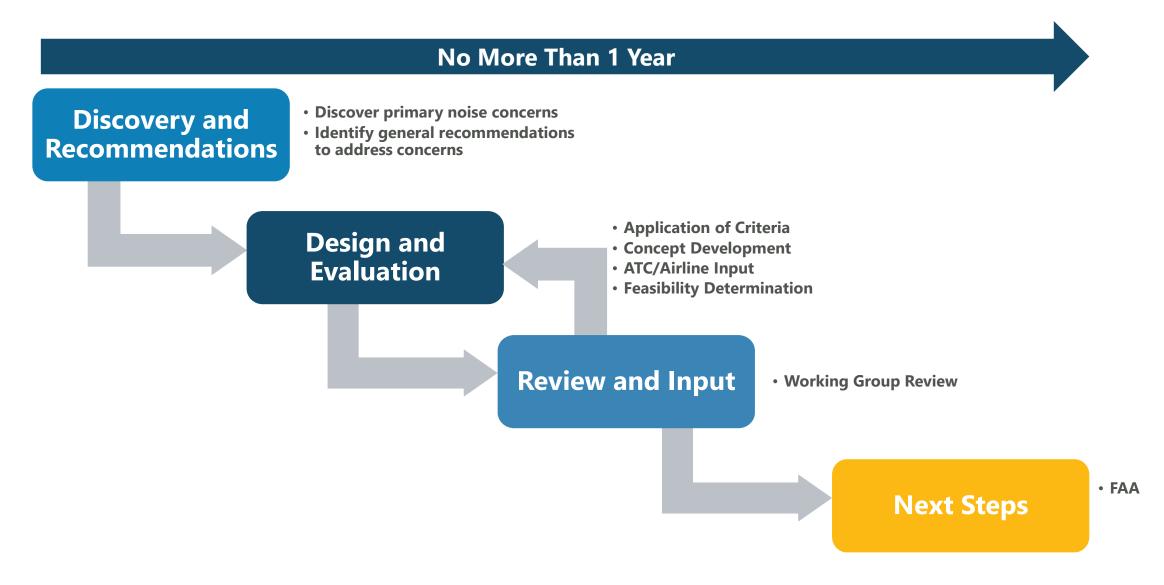
Overview of Air Traffic Evaluation: Process Overview

East County Air Traffic Evaluation Objective

- Discover and identify SDIA aircraft noise concerns/issues in East County
- Q Identify air traffic related concepts to address concerns/issues
- Design potential procedure designs to meet the intent
- Determine feasibility of potential procedure designs



East County Air Traffic Evaluation Process Overview





Design and Evaluation Parameters

- **S** Design Parameters
 - Do not change aircraft flight paths at or below 3,000 feet above SDIA's elevation
 - Do not impact safety
 - Meet FAA design criteria
 - Fit within existing airspace
 - Do not impact capacity of SDIA
 - Do not move noise to new non-compatible areas
- Operations Data and Design Tool
 - Evaluate post-November 2016 operations
 - Use FAA's Terminal Area Route Generation, Evaluation and Traffic Simulation (TARGETS) design tool to design concept procedures.



Important Factors

Will:

- Propose designs compatible with existing air traffic environment
- Gather critical input from East County Working Group during design process
- Coordinate with FAA ATO staff during concept design process

Will not:

- Propose designs that require FAA waivers
- Propose designs that will negatively impact SDIA capacity
- Conduct all steps in FAA Order 7100.41A
- Evaluate non-SDIA traffic overflights
- Evaluate "restriction" type proposals that require 14 CFR Part 161 study



Set Realistic Expectations

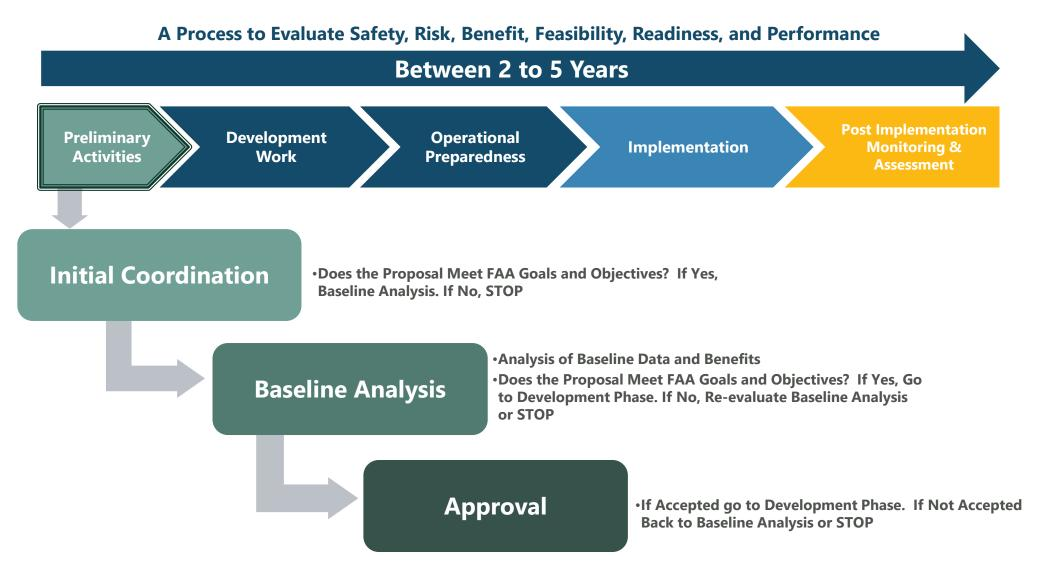
- **?** What are we doing here?
 - Understand noise concerns for individual communities and East County as a whole
 - Discover and develop ideas to address noise concerns
 - Determine if the ideas are feasible for both short- and long-term relief
 - Assess overall effect a feasible idea has on the communities within East County
- ? Will there be aircraft noise relief?
 - Implementation of feasible concepts relies on FAA and airline support
 - Maintain a balance to address all community concerns in East County as a whole and those for individual communities in East County
 - Maintain a balance between airport/air traffic efficiency and noise relief
- Provided How long will it take to get noise relief if found to be feasible?
 - Can take between 2 and 5 years: depends on the proposed concept and environmental review requirements
 - Concepts requiring new technology and airline investment can take even longer than 5 years

Overview of Flight Procedure Analysis:

FAA Process Overview



FAA Process and 7100.41 Phase 1 - Preliminary Activities

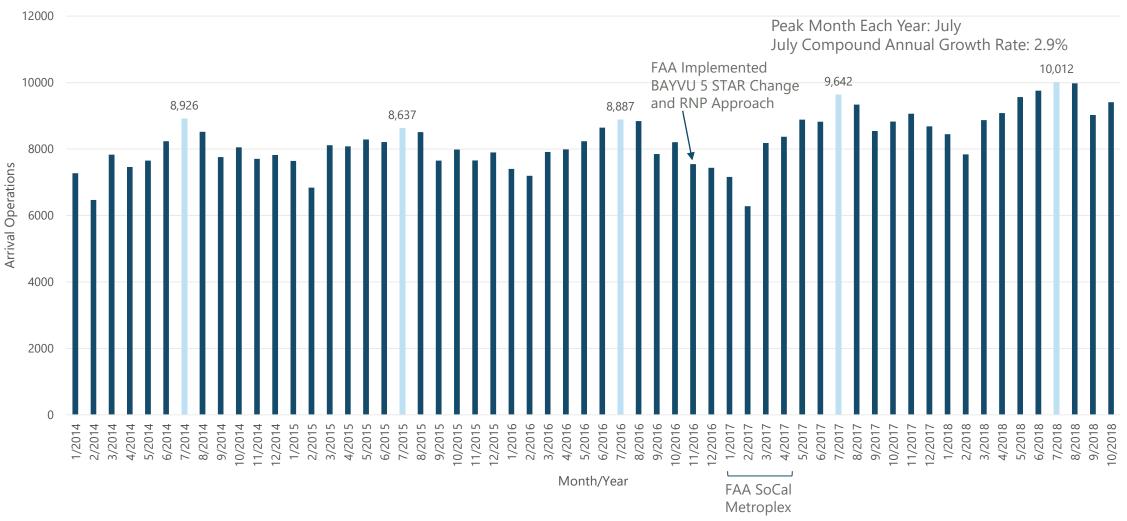


Understanding East County Concerns related to Aircraft Noise and Overflights

Historic and Existing SDIA Arrival Traffic Patterns over East County

Runway 27 Arrivals – Monthly Operations Since 2014



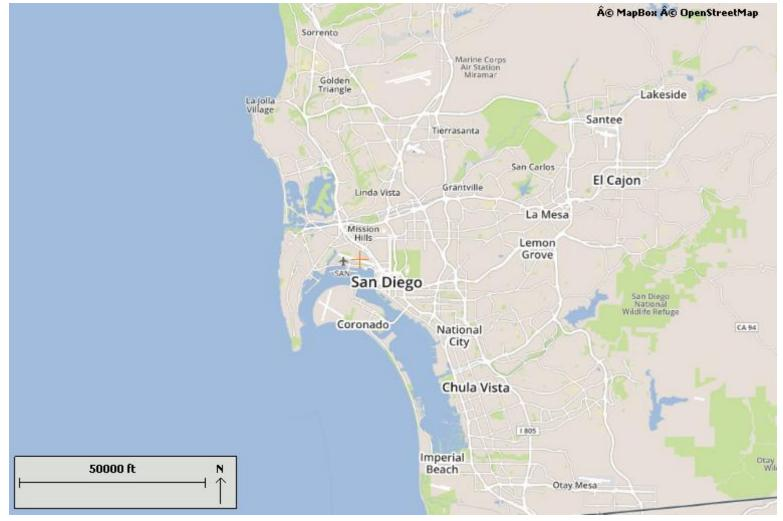


SOURCE: : San Diego County Regional Airport Authority Airport Noise and Operations Management System, November 2018.

NOTE: Counts include all operations designated as arrivals to Runway 27



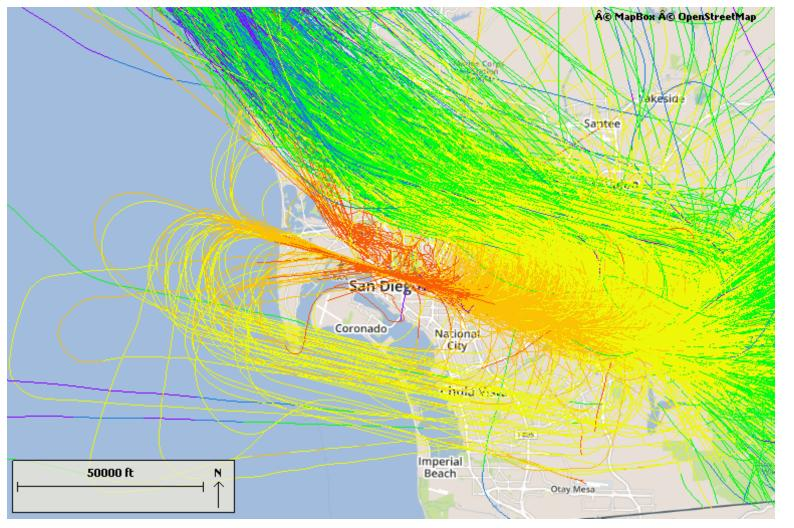
Runway 27 Arrivals - Flight Tracks San Diego Metropolitan Area - July 2014



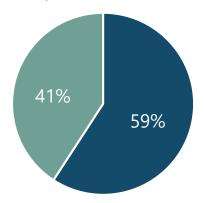
SOURCE: : San Diego County Regional Airport Authority Airport Noise and Operations Management System, November 2018.



Runway 27 Arrivals - Flight Tracks by Altitude San Diego Metropolitan Area - July 2014

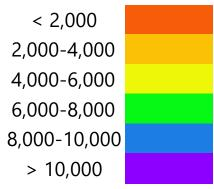


Percentage of Arrivals from North/Northwest and East





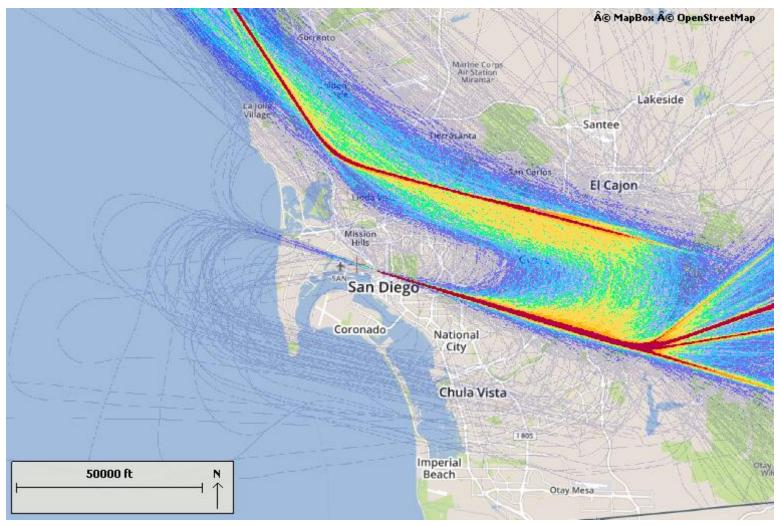
Track Altitude Ranges (feet above SDIA airfield elevation)

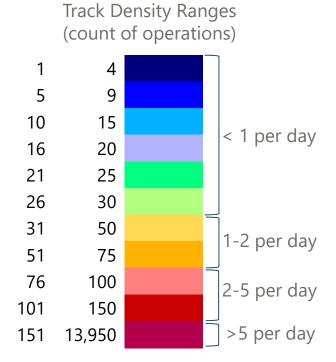


SOURCE: : San Diego County Regional Airport Authority Airport Noise and Operations Management System, November 2018.

NOTES: SDIA airfield elevation is 17 feet MSL; Total Runway 27 arrivals was 8,926 for July 2014

Runway 27 Arrivals - Flight Track Density Analysis San Diego Metropolitan Area - July 2014



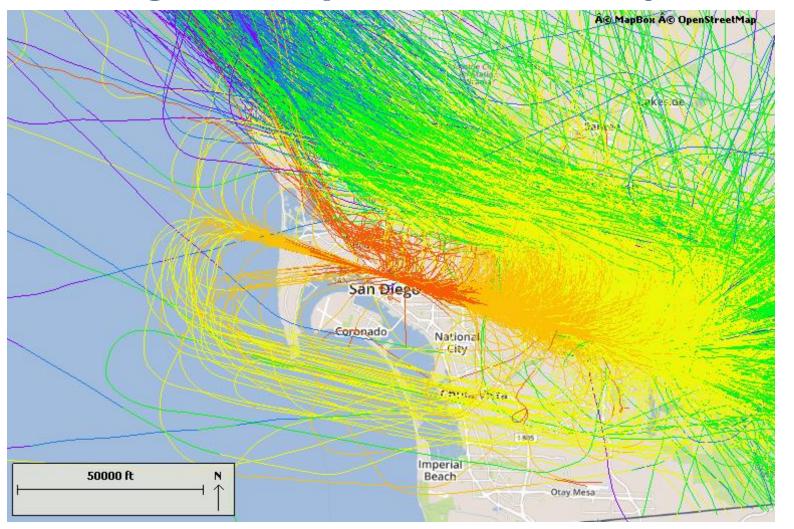


SOURCE: : San Diego County Regional Airport Authority Airport Noise and Operations Management System, November 2018.

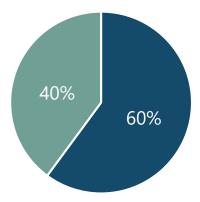


Note: Total Runway 27 arrivals was 8,926 for July 2014

Runway 27 Arrivals - Flight Tracks by Altitude San Diego Metropolitan Area - July 2015

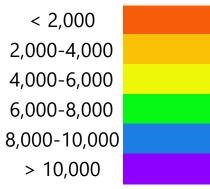


Percentage of Arrivals from North/Northwest and East



■ East ■ North/Northwest

Track Altitude Ranges (feet above SDIA airfield elevation)

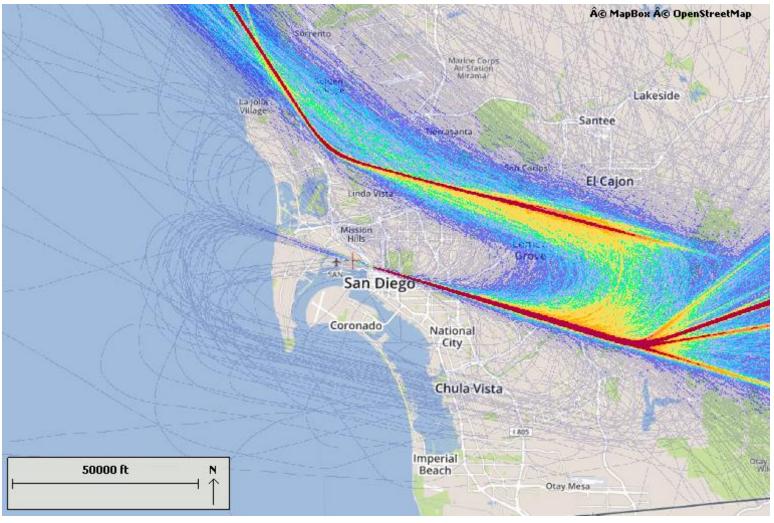


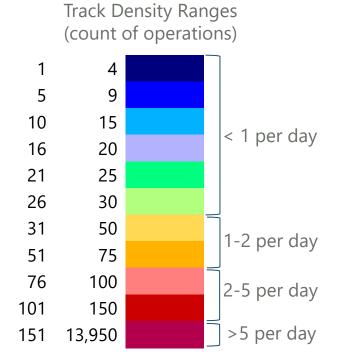
SOURCE: : San Diego County Regional Airport Authority Airport Noise and Operations Management System, November 2018.

NOTES: SDIA airfield elevation is 17 feet MSL; Total Runway 27 arrivals was 8,637 for July 2015



Runway 27 Arrivals - Flight Track Density Analysis San Diego Metropolitan Area - July 2015

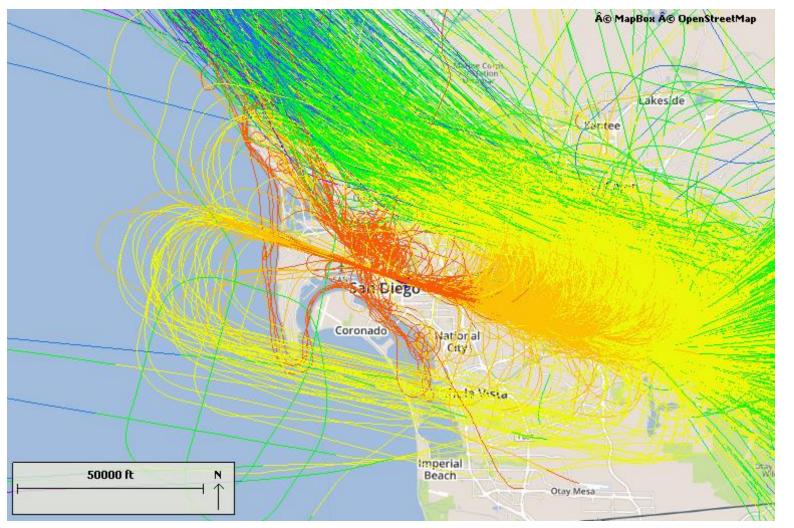




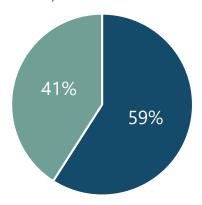
SOURCE: : San Diego County Regional Airport Authority Airport Noise and Operations Management System, November 2018.

Note: Total Runway 27 arrivals was 8,637 for July 2015

Runway 27 Arrivals - Flight Tracks by Altitude San Diego Metropolitan Area - July 2016

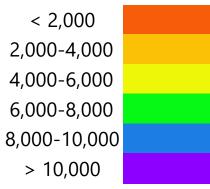


Percentage of Arrivals from North/Northwest and East





Track Altitude Ranges (feet above SDIA airfield elevation)

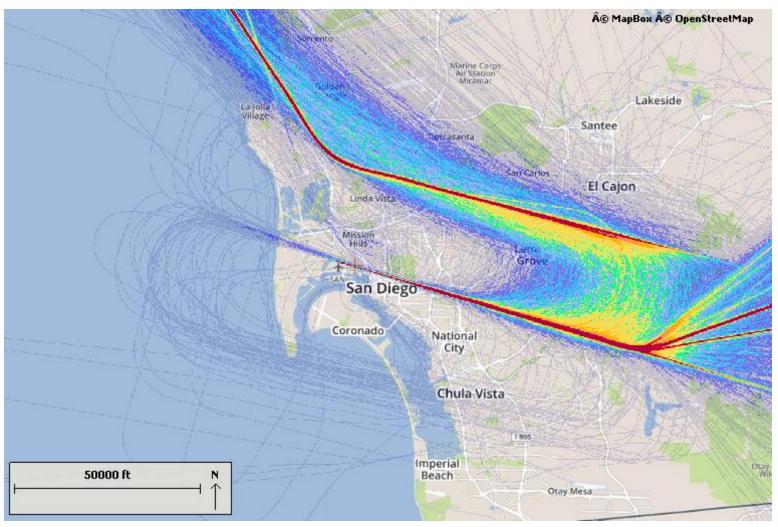


SOURCE: : San Diego County Regional Airport Authority Airport Noise and Operations Management System, November 2018.

NOTES: SDIA airfield elevation is 17 feet MSL; Total Runway 27 arrivals was 8,887 for July 2016



Runway 27 Arrivals - Flight Track Density Analysis San Diego Metropolitan Area - July 2016



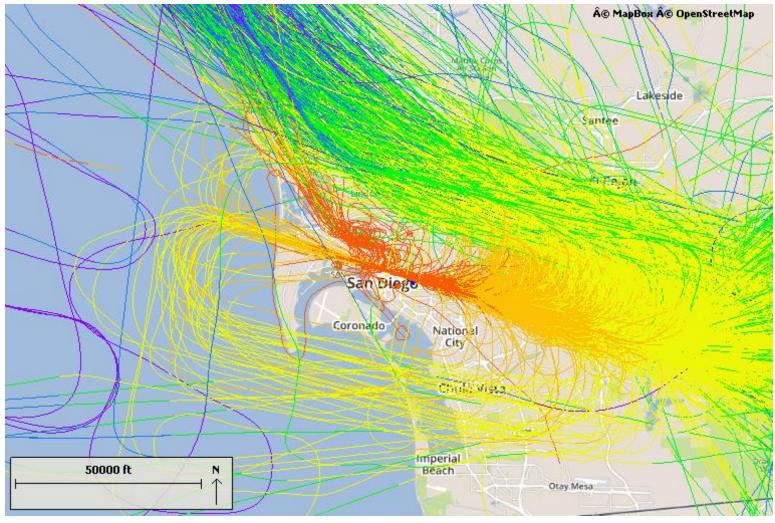
Track Density Ranges (count of operations) 10 15 < 1 per day 20 26 30 50 1-2 per day 100 2-5 per day 101 150 >5 per day 13,950 151

SOURCE: : San Diego County Regional Airport Authority Airport Noise and Operations Management System, November 2018.

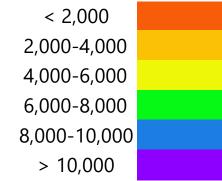
Note: Total Runway 27 arrivals was 8,887 for July 2016



Runway 27 Arrivals - Flight Tracks by Altitude San Diego Metropolitan Area - November 2016



Track Altitude Ranges (feet above SDIA airfield elevation)

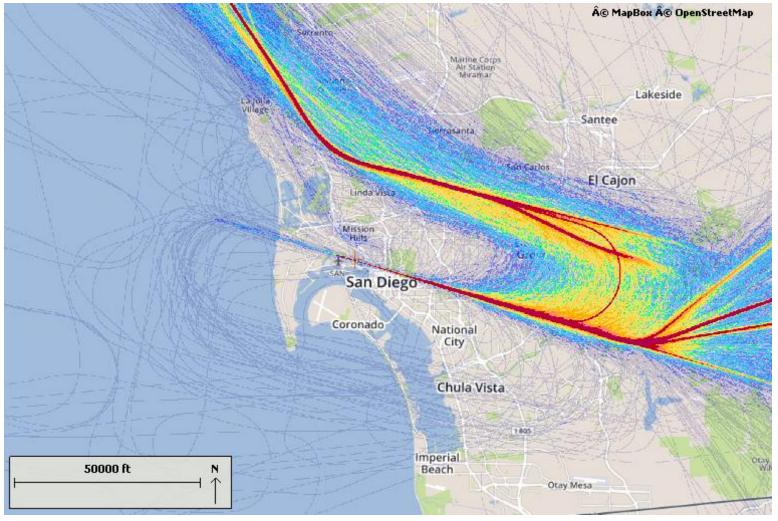


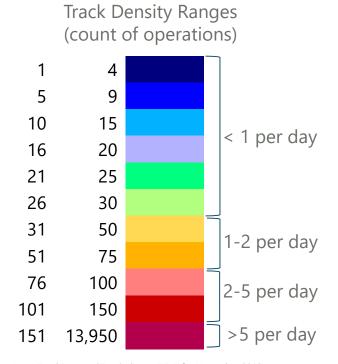
SOURCE: : San Diego County Regional Airport Authority Airport Noise and Operations Management System, November 2018.

NOTES: SDIA airfield elevation is 17 feet MSL; Total Runway 27 arrivals was 7,547 for November 2016



Runway 27 Arrivals - Flight Track Density Analysis San Diego Metropolitan Area - November 2016



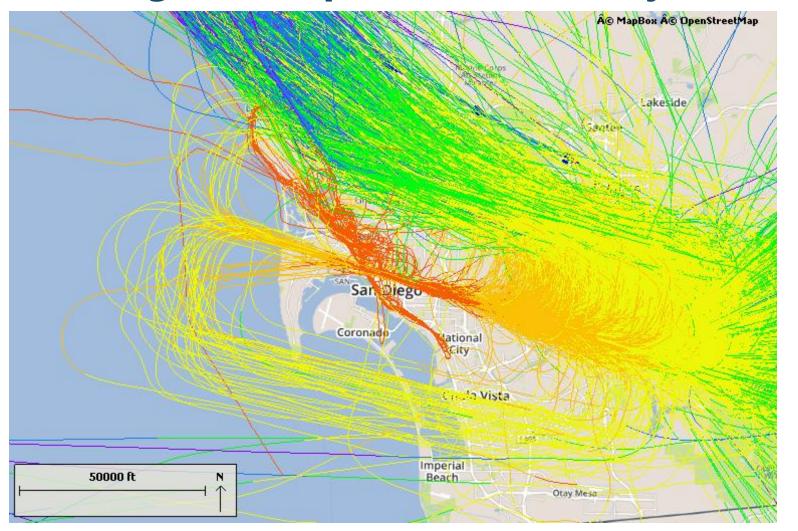


SOURCE: : San Diego County Regional Airport Authority Airport Noise and Operations Management System, November 2018.

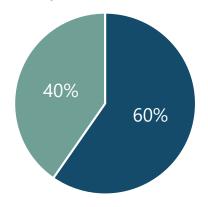
Note: Total Runway 27 arrivals was 7,547 for November 2016



Runway 27 Arrivals - Flight Tracks by Altitude San Diego Metropolitan Area - July 2017

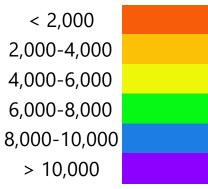


Percentage of Arrivals from North/Northwest and East



■ East ■ North/Northwest

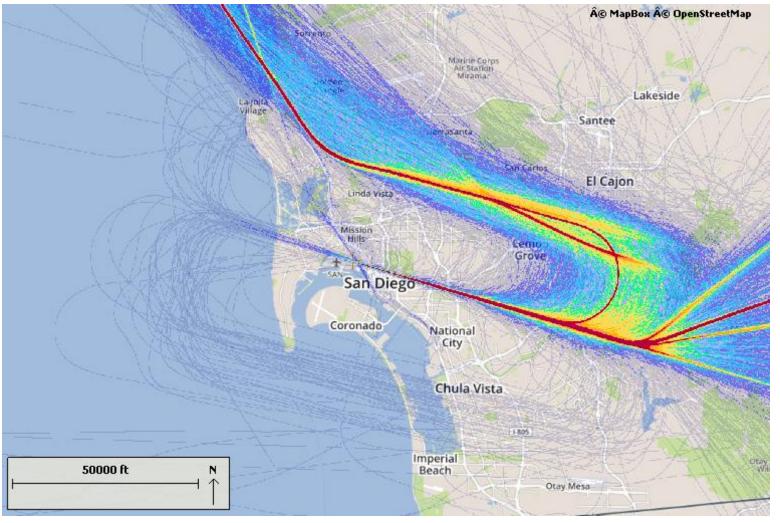
Track Altitude Ranges (feet above SDIA airfield elevation)

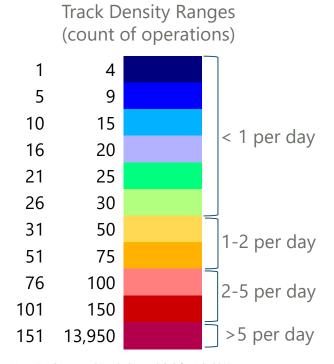


SOURCE: : San Diego County Regional Airport Authority Airport Noise and Operations Management System, November 2018.

NOTES: SDIA airfield elevation is 17 feet MSL; Total Runway 27 arrivals was 9,642 for July 2017

Runway 27 Arrivals - Flight Track Density Analysis San Diego Metropolitan Area - July 2017



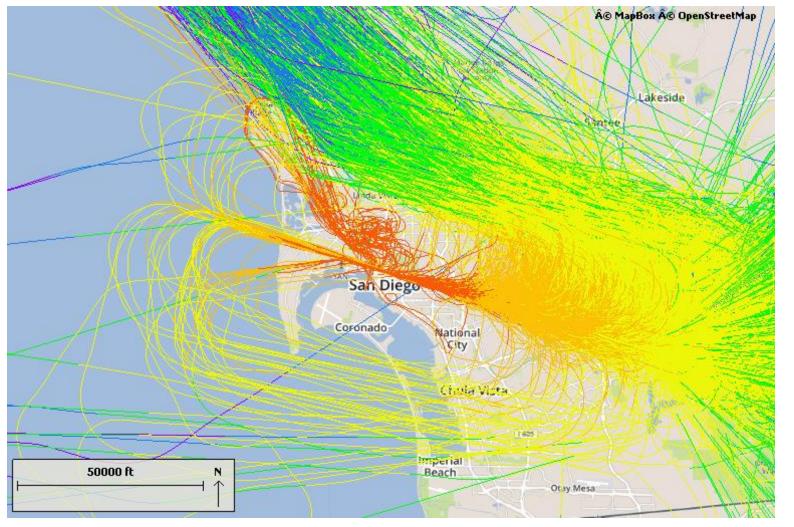


SOURCE: : San Diego County Regional Airport Authority Airport Noise and Operations Management System, November 2018.

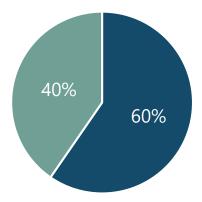
IIIII RICONDO®

Note: Total Runway 27 arrivals was 9,642 for July 2017

Runway 27 Arrivals - Flight Tracks by Altitude San Diego Metropolitan Area - July 2018




Percentage of Arrivals from North/Northwest and East



■ East ■ North/Northwest

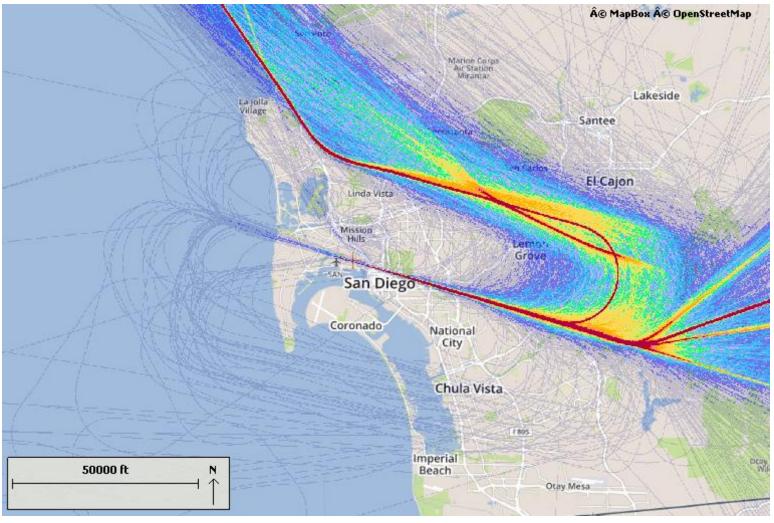
Track Altitude Ranges (feet above SDIA airfield elevation)



SOURCE: : San Diego County Regional Airport Authority Airport Noise and Operations Management System, November 2018.

NOTES: SDIA airfield elevation is 17 feet MSL; Total Runway 27 arrivals was 10,012 for July 2018

Runway 27 Arrivals - Flight Track Density Analysis San Diego Metropolitan Area - July 2018



Track Density Ranges (count of operations) 10 15 < 1 per day 20 26 30 50 1-2 per day 100 2-5 per day 101 150 >5 per day 151 13,950

SOURCE: : San Diego County Regional Airport Authority Airport Noise and Operations Management System, November 2018.

RICONDO® San Diego International Airport | SDIA East C

Note: Total Runway 27 arrivals was 10,012 for July 2018

Understanding East County Concerns related to Aircraft Noise and Overflights

Class B and Existing Published Flight Procedures



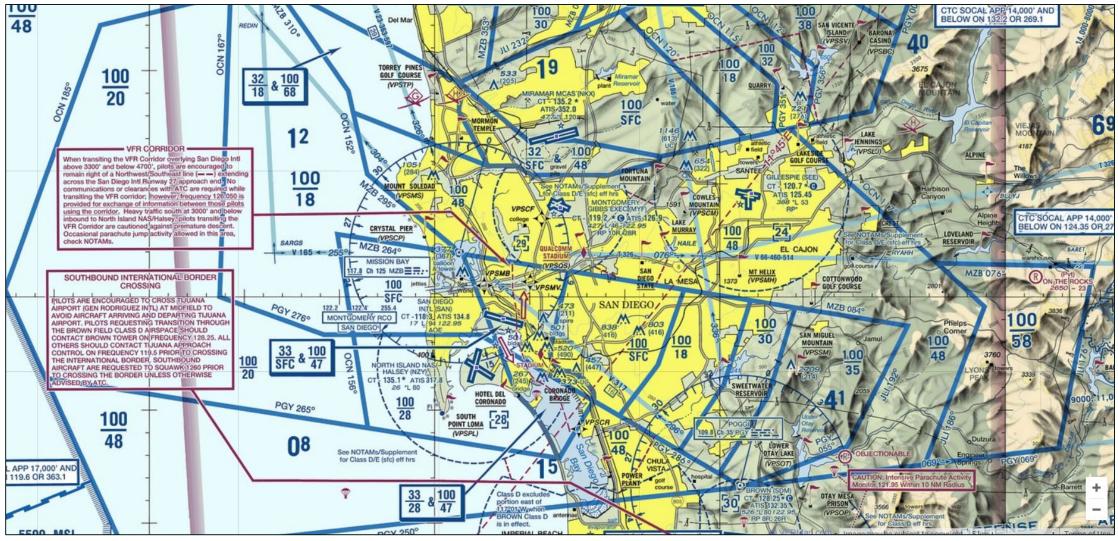
Class B Airspace

- Controlled (radar monitored by a controller and in contact with pilot) airspace from the ground to 10,000 feet MSL surrounding each of the nation's busiest airports, including SDIA.
- The configuration of each Class B airspace area is individually tailored to contain operations below 10,000 feet MSL to/from a major airport, and is defined three-dimensionally with multiple layers (some Class B airspace areas resemble upside-down wedding cakes).
- Operating Rules and Pilot/Equipment Requirements:
 - 1. ATC Clearance. Regardless of weather conditions, an ATC clearance is required prior to operating within Class B airspace.
 - 2. Pilot Certification.
 - 3. Equipment. (a) Two-way radio; and (b) Unless otherwise authorized by ATC, an operable radar beacon transponder with automatic altitude reporting equipment.
- Class B airspace is charted on Sectional Charts, Instrument Flight Rule (IFR) En Route Low Altitude charts, and Terminal Area Charts where appropriate.

Reference Aeronautical Information Manual (AIM) Paragraph 3-2-3

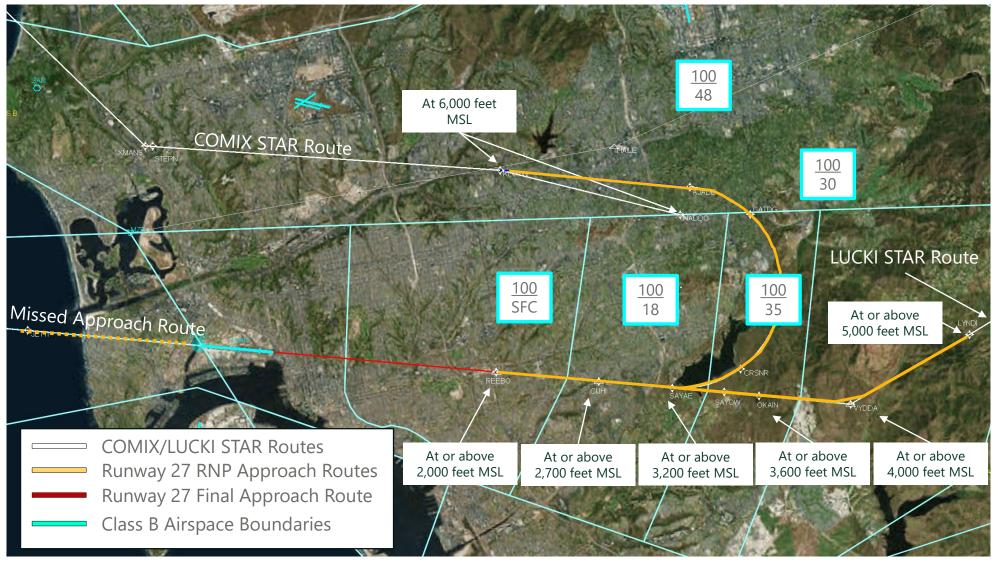


San Diego Class B Airspace





East County SAN Northwest Arrivals – Published Procedures and Class B Airspace



Mean Sea Level (MSL) - height above sea level; Above Ground Level (AGL) - height above the ground

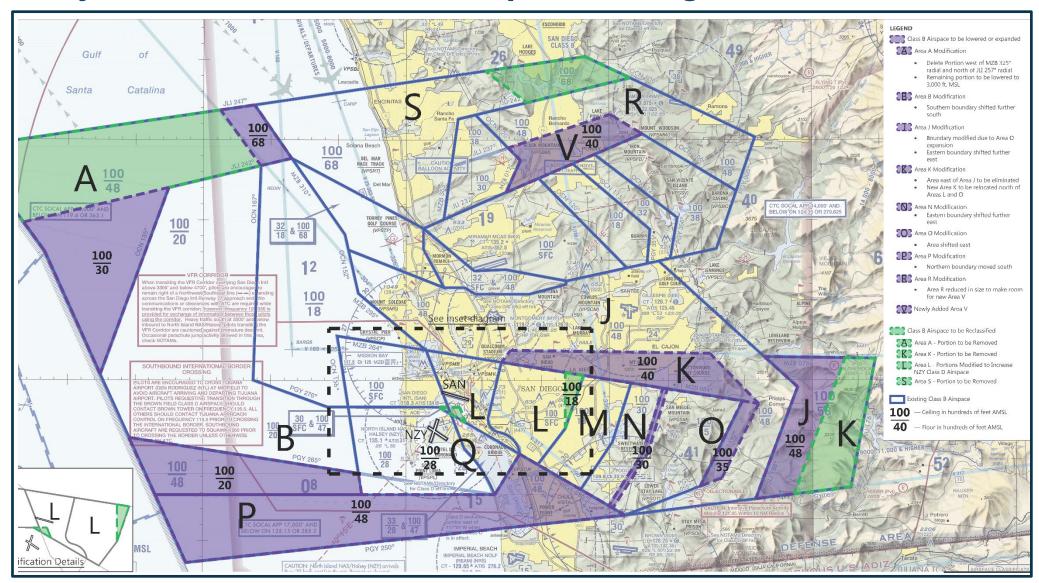


Understanding East County Concerns related to Aircraft Noise and Overflights

Potential Future Changes

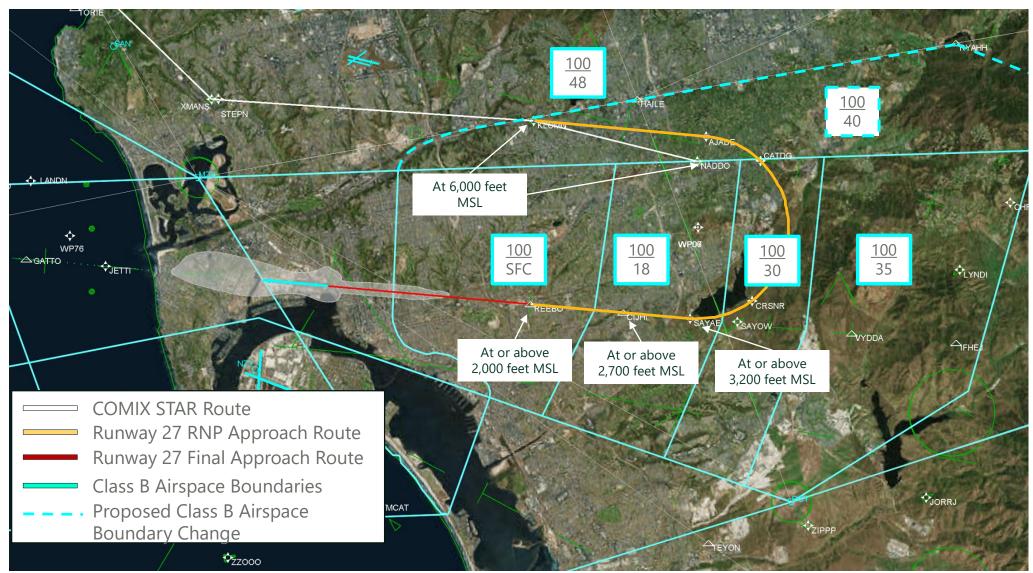


East County Arrivals Slide – Class B Airspace Redesign





East County SAN Northwest Arrivals – Procedures and Class B Airspace







Understanding East County Concerns related to Aircraft Noise and Overflights

Workgroup Concerns – Open Discussion





Next Steps

- Review issues/concerns and consolidate
- Assess potential high level concepts to address concerns

