# SAN DIEGO COUNTY REGIONAL AIRPORT AUTHORITY

C. April Boling
Board Chair

Greg Cox

Jim Desmond

# AIRPORT LAND USE COMMISSION AGENDA

Robert H. Gleason Lloyd B. Hubbs Jim Janney Mark Kersey Paul Robinson Mary Sessom

Thursday, September 15, 2016 9:00 A.M. or immediately following the Board Meeting

#### **Ex-Officio Board Members**

San Diego International Airport
SDCRAA Administration Building – Third Floor
Board Room
3225 N. Harbor Drive
San Diego, California 92101

Laurie Berman Eraina Ortega Col. Jason Woodworth

President / CEO
Thella F. Bowens

Live webcasts of Authority Board meetings can be accessed at <a href="http://www.san.org/Airport-Authority/Meetings-Agendas/ALUC">http://www.san.org/Airport-Authority/Meetings-Agendas/ALUC</a>

Pursuant to California Public Utilities Code §§ 21670-21679.5, the Airport Land Use Commission ("Commission") is responsible for coordinating the airport planning of public agencies within San Diego County. The Commission has the legal responsibility to formulate airport land use compatibility plans ("ALUCPs") that will (a) provide for the orderly growth of each public airport and the areas surrounding the airport within the County and (b) safeguard the general welfare of the inhabitants within the vicinity of each airport and the public in general. Pursuant to §21670.3, the San Diego County Regional Airport Authority serves as the Commission.

This Agenda contains a brief general description of each item to be considered. The indication of a recommended action does not indicate what action (if any) may be taken. *Please note that agenda items may be taken out of order.* If comments are made to the Commission without prior notice or are not listed on the Agenda, no specific answers or responses should be expected at this meeting pursuant to State law.

Staff Reports and documentation relating to each item of business on the Agenda are on file in the Corporate & Information Governance/Authority Clerk Department and are available for public inspection.

**NOTE:** Pursuant to Authority Code Section 2.15, all Lobbyists shall register as an Authority Lobbyist with the Authority Clerk within ten (10) days of qualifying as a lobbyist. A qualifying lobbyist is any individual who receives \$100 or more in any calendar month to lobby any Commission Member or employee of the Authority for the purpose of influencing any action of the Authority. To obtain Lobbyist Registration Statement Forms, contact the Corporate & Information Governance/Authority Clerk Department.

PLEASE COMPLETE A "REQUEST TO SPEAK" FORM PRIOR TO THE COMMENCEMENT OF THE MEETING AND SUBMIT IT TO THE AUTHORITY CLERK. PLEASE REVIEW THE POLICY FOR PUBLIC PARTICIPATION IN BOARD AND BOARD COMMISSION MEETINGS (PUBLIC COMMENT) LOCATED AT THE END OF THE AGENDA.



Airport Land Use Commission Agenda Thursday, September 15, 2016 Page 2 of 4

#### **CALL TO ORDER:**

#### **PLEDGE OF ALLEGIANCE:**

#### **ROLL CALL:**

#### **NON-AGENDA PUBLIC COMMENT:**

Non-Agenda Public Comment is reserved for members of the public wishing to address the Commission on matters for which another opportunity to speak **is not provided on the Agenda**, and which is within the jurisdiction of the Commission. Please submit a completed speaker slip to the Authority Clerk. *Each individual speaker is limited to three (3) minutes. Applicants, groups and jurisdictions referring items to the Board for action are limited to five (5) minutes.* 

**Note:** Persons wishing to speak on specific items should reserve their comments until the specific item is taken up by the Commission.

#### **CONSENT AGENDA (Items 1-4):**

The Consent Agenda contains items that are routine in nature and non-controversial. It also contains consistency determinations that have been deemed consistent or conditionally consistent. The matters listed under 'Consent Agenda' may be approved by one motion. Any Commission Member may remove an item for separate consideration. Items so removed will be heard before the scheduled New Business items, unless otherwise directed by the Chair.

#### 1. APPROVAL OF MINUTES:

The Airport Land Use Commission is requested to approve minutes of prior Commission meetings.

RECOMMENDATION: Approve the minutes of the July 21, 2016 regular meeting.

#### **CONSISTENCY DETERMINATIONS**

2. REPORT OF LAND USE ACTIONS DETERMINED TO BE CONSISTENT WITH AIRPORT LAND USE COMPATIBILITY PLANS:

The Commission is requested to receive the report.

RECOMMENDATION: Receive the report.

(Airport Planning: Angela Jamison, Manager)

3. CONSISTENCY DETERMINATION – SAN DIEGO INTERNATIONAL AIRPORT - AIRPORT LAND USE COMPATIBILITY PLAN – CONSTRUCTION OF 34 ATTACHED RESIDENTIAL UNITS AT 2828-2834 BROADWAY, CITY OF SAN DIEGO:

The Commission is requested to make a consistency determination on a proposed project in the City of San Diego.

RECOMMENDATION: Adopt Resolution No. 2016-0013 ALUC, making the determination that the project is conditionally consistent with the San Diego International Airport - Airport Land Use Compatibility Plan.

(Airport Planning: Angela Jamison, Manager)

4. CONSISTENCY DETERMINATION – SAN DIEGO INTERNATIONAL AIRPORT - AIRPORT LAND USE COMPATIBILITY PLAN – CONSTRUCTION OF A DETACHED RESIDENTIAL UNIT AT 4925 SARATOGA AVENUE, CITY OF SAN DIEGO:

The Commission is requested to make a consistency determination on a proposed project in the City of San Diego.

RECOMMENDATION: Adopt Resolution No. 2016-0014 ALUC, making the determination that the project is conditionally consistent with the San Diego International Airport - Airport Land Use Compatibility Plan.

(Airport Planning: Angela Jamison, Manager)

#### **PUBLIC HEARINGS:**

#### **OLD BUSINESS:**

#### **NEW BUSINESS:**

5. STATUS UPDATE AND POSSIBLE POLICY DIRECTION ON AIRPORT LAND USE COMPATIBILITY PLANS:

The Commission is requested to receive the update.

RECOMMENDATION: Receive the presentation and possibly provide policy direction to staff.

(Airport Planning: Angela Jamison, Manager)

#### **COMMISSION COMMENT:**

#### ADJOURNMENT:

## Policy for Public Participation in Board, Airport Land Use Commission (ALUC), and Committee Meetings (Public Comment)

- 1) Persons wishing to address the Board, ALUC, and Committees shall complete a "Request to Speak" form prior to the initiation of the portion of the agenda containing the item to be addressed (e.g., Public Comment and General Items). Failure to complete a form shall not preclude testimony, if permission to address the Board is granted by the Chair.
- 2) The Public Comment Section at the beginning of the agenda is limited to eighteen (18) minutes and is reserved for persons wishing to address the Board, ALUC, and Committees on any matter for which another opportunity to speak is not provided on the Agenda, and on matters that are within the jurisdiction of the Board. A second Public Comment period is reserved for general public comment later in the meeting for those who could not be heard during the first Public Comment period.
- 3) Persons wishing to speak on specific items listed on the agenda will be afforded an opportunity to speak during the presentation of individual items. Persons wishing to speak on specific items should reserve their comments until the specific item is taken up by the Board, ALUC and Committees. Public comment on specific items is limited to twenty (20) minutes ten (10) minutes for those in favor and ten (10) minutes for those in opposition of an item. Each individual speaker will be allowed three (3) minutes, and applicants and groups will be allowed five (5) minutes.
- 4) If many persons have indicated a desire to address the Board, ALUC and Committees on the same issue, then the Chair may suggest that these persons consolidate their respective testimonies.

  Testimony by members of the public on any item shall be limited to three (3) minutes per individual speaker and five (5) minutes for applicants, groups and referring jurisdictions.
- 5) Pursuant to Authority Policy 1.33 (8), recognized groups must register with the Authority Clerk prior to the meeting.
- 6) After a public hearing or the public comment portion of the meeting has been closed, no person shall address the Board, ALUC, and Committees without first obtaining permission to do so.

#### **Additional Meeting Information**

**NOTE:** This information is available in alternative formats upon request. To request an Agenda in an alternative format, or to request a sign language or oral interpreter, or an Assistive Listening Device (ALD) for the meeting, please telephone the Authority Clerk's Office at (619) 400-2400 at least three (3) working days prior to the meeting to ensure availability.

For your convenience, the agenda is also available to you on our website at <a href="https://www.san.org">www.san.org</a>.

For those planning to attend the Board meeting, parking is available in the public parking lot located directly in front of the Administration Building. Bring your ticket to the third floor receptionist for validation.

You may also reach the Administration Building by using public transit via the San Diego Metropolitan Transit System, Route 992. The MTS bus stop at Terminal 1 is a very short walking distance from the Administration Building. ADA paratransit operations will continue to serve the Administration Building as required by Federal regulation. For MTS route, fare and paratransit information, please call the San Diego MTS at (619) 233-3004 or 511. For other Airport related ground transportation questions, please call (619) 400- 2685.

UPCOMING MEETING SCHEDULE					
Date	Day	Time	Meeting Type	Location	
October 20	Thursday	9:00 am	Regular	Board Room	

# AIRPORT LAND USE COMMISSION MINUTES THURSDAY, JULY 21, 2016 SAN DIEGO INTERNATIONAL AIRPORT BOARD ROOM

<u>CALL TO ORDER:</u> Vice Chair Robinson called the regular meeting of the Airport Land Use Commission to order at 9:52 a.m. on Thursday, July 21, 2016, in the Board Room at the San Diego International Airport, Administration Building, 3225 North Harbor Drive, San Diego, CA 92101.

#### PLEDGE OF ALLEGIANCE:

#### **ROLL CALL:**

PRESENT: Commissioner Members: Lt Col Adamiec (on behalf of Col.,

Woodworth), Berman (Ex Officio), Cox, Desmond, Gleason, Hubbs,

Janney, Kersey, Robinson

ABSENT: Commissioner Members: Boling, Ortega (Ex Officio), Sessom

ALSO PRESENT: Angela Shafer-Payne, Vice President of Operations; Amy

Gonzalez, General Counsel; Tony R. Russell, Director, Corporate and Information Governance/Authority Clerk; Vanessa Scarbrough,

Assistant Authority Clerk II

#### NON-AGENDA PUBLIC COMMENT: None.

#### CONSENT AGENDA (Items 1-3):

ACTION: Moved by Commissioner Janney and seconded by Commissioner Desmond to approve the Consent Agenda. Motion carried by the following vote: YES – Cox, Desmond, Gleason, Hubbs, Janney, Kersey, Robinson; NO – None; ABSENT – Boling, Sessom. (Weighted Vote Points: YES – 79; No – 0; ABSENT - 21)

#### 1. APPROVAL OF MINUTES:

RECOMMENDATION: Approve the minutes of the June 23, 2016 regular meeting.

#### **CONSISTENCY DETERMINATIONS**

2. REPORT OF LAND USE ACTIONS DETERMINED TO BE CONSISTENT WITH AIRPORT LAND USE COMPATIBILITY PLANS:

RECOMMENDATION: Receive the report.

Airport Land Use Commission Meeting Minutes Thursday, July 21, 2016 Page 2 of 2

3. CONSISTENCY DETERMINATION – SAN DIEGO INTERNATIONAL AIRPORT - AIRPORT LAND USE COMPATIBILITY PLAN – CONSTRUCTION OF DETACHED RESIDENTIAL UNIT AT 2670 E STREET, CITY OF SAN DIEGO: RECOMMENDATION: Adopt Resolution No. 2016-0012 ALUC, making the determination that the project is conditionally consistent with the San Diego International Airport - Airport Land Use Compatibility Plan.

**PUBLIC HEARINGS:** None

**OLD BUSINESS:** None

#### **NEW BUSINESS:**

4. STATUS UPDATE AND POSSIBLE POLICY DIRECTION ON AIRPORT LAND USE COMPATIBILITY PLANS:

Angela Jamison, Manager, Airport Planning, provided an update on the Airport Land Use Compatibility Plans which included the status of Naval Air Station North Island and Rural Airport – Airport Land Use Compatibility Plan (ALUCP).

RECOMMENDATION: Receive the presentation and possibly provide policy direction to staff.

ACTION: No action was taken on this item.

**COMMISSION COMMENT:** None

**ADJOURNMENT:** The meeting was adjourned at 9:53 a.m.

APPROVED BY A MOTION OF THE AIRPORT LAND USE COMMISSION THIS 15<sup>th</sup> DAY OF SEPTEMBER, 2016.

TONY R. RUSSELL
DIRECTOR, CORPORATE & INFORMATION
GOVERNANCE /AUTHORITY CLERK

APPROVED AS TO FORM:

AMY GONZALEZ
GENERAL COUNSEL

#### **Airport Land Use Commission**

Report of Land Use Actions Determined to be Consistent with Airport Land Use Compatibility Plans (ALUCPs)

Item No.

Meeting Date: **September 15, 2016** 

Pursuant to Airport Authority Policy 8.30, and acting in its delegated capacity as the Airport Land Use Commission (ALUC) for San Diego County, Airport Authority staff has determined that the following land use actions are consistent with their respective ALUCPs:

#### McClellan-Palomar Airport ALUCP

# Carlsbad Oaks North Business Park Specific Plan Amendment, Faraday Avenue and El Fuerte Street, City of Carlsbad

Deemed Complete & Consistent on August 4, 2016

<u>Description of Project</u>: The proposed project involves a specific plan amendment to remove a requirement for auxiliary commercial uses for an industrial park on two properties within the plan area. The project does not add any additional uses or change the underlying industrial zone. No physical construction is proposed.

<u>Noise Contours</u>: The proposed project is located outside the 60 dB CNEL noise contour. The ALUCP identifies all uses located outside the 60 dB CNEL noise contour as compatible with airport uses.

<u>Airspace Protection Surfaces</u>: The proposed project is in compliance with the ALUCP airspace protection surfaces because no physical construction is proposed.

<u>Safety Zones</u>: The proposed project is located within Safety Zones 4 and 6. The ALUCP identifies industrial uses located within Safety Zones 4 and 6 respectively as conditionally compatible, subject to intensity limitations, and compatible with airport uses.

<u>Overflight Notification</u>: The proposed project is located within the overflight notification area. The ALUCP requires recordation of an overflight notification only for new residential uses.

#### **Brown Field Municipal Airport ALUCP**

East Otay Mesa Business Park General and Specific Plan Amendments and Zone Reclassification, Otay Mesa Road at State Route 125, County of San Diego

Deemed Complete & Consistent on August 18, 2016

<u>Description of Project</u>: The project involves general and specific plan amendments and a zone reclassification to establish a new residential and commercial mixed-use village land use designation and zone without any physical development.

Noise Contours: The project area lies partially within the 60-65 decibel Community Noise Equivalent Level (dB CNEL) noise exposure contour. The County General Plan Noise Element and Zoning Ordinance implement the sound attenuation requirements of the ALUCP as applicable for residential and commercial land uses.

<u>Airspace Protection Surfaces</u>: The project area lies within the airspace protection surfaces. The County protects airspace by requiring determinations of no hazard to air navigation from the Federal Aviation Administration (FAA) as applicable and compliance with any FAA determination conditions for future land use projects.

<u>Safety Zones</u>: The project area lies within Safety Zones 2, 4, and 6. The project includes an overlay zone reclassification for ALUCP consistency review to ensure future land use proposals in the project area abide by the density and intensity limits of the ALUCP.

Overflight Notification: The project area lies within the overflight notification area. The County provides for overflight notification for new residences with recorded overflight agreement requirements on affected properties.

Brown Field Municipal Airport, Gillespie Field, Montgomery-Gibbs Executive Airport, Marine Corps Air Station (MCAS) Miramar, and San Diego International Airport (SDIA) ALUCPs

Amendment to Land Development Code for Affordable House Density Bonus Regulations, City of San Diego

Deemed Complete & Consistent on July 28, 2016

<u>Description of Project</u>: The project proposes amendments to the City of San Diego Land Development Code in order to align municipal regulations for affordable housing density with newly enacted State law. None of the amendments has a direct bearing upon airport related matters and do not include any physical improvements.

<u>Noise Contours</u>: The proposed project does not involve any actual development and thus does not impact any noise exposure contours of any ALUCP.

<u>Airspace Protection Surfaces</u>: The proposed project does not involve any actual development and thus does not impact any airspace protection surfaces of any ALUCP.

<u>Safety Zones</u>: The proposed project does not involve any actual development and thus does not impact any safety zones of any ALUCP.

<u>Overflight Notification</u>: The proposed project does not involve any actual development and thus does not impact any overflight notification requirements of any ALUCP.

# Amendment to Land Development Code for Emergency Homeless Shelters and Continuing Care Retirement Communities, City of San Diego

Deemed Complete & Consistent on July 28, 2016

<u>Description of Project</u>: The project proposes amendments to the City of San Diego Land Development Code in order to align municipal regulations for emergency homeless shelters with newly enacted State law and additionally create a new land use classification for continuing care retirement community. None of the amendments has a direct bearing upon airport related matters and do not include any physical improvements.

<u>Noise Contours</u>: The proposed project does not involve any actual development and thus does not impact any noise exposure contours of any ALUCP.

<u>Airspace Protection Surfaces</u>: The proposed project does not involve any actual development and thus does not impact any airspace protection surfaces of any ALUCP.

<u>Safety Zones</u>: The proposed project does not involve any actual development and thus does not impact any safety zones of any ALUCP.

<u>Overflight Notification</u>: The proposed project does not involve any actual development and thus does not impact any overflight notification requirements of any ALUCP.

# CONSISTENCY DETERMINATION SAN DIEGO INTERNATIONAL AIRPORT (SDIA) AIRPORT LAND USE COMPATIBILITY PLAN (ALUCP) September 15, 2016

Item # 3

Resolution # 2016-0013 ALUC

Recommendation: Conditionally Consistent

# CONSTRUCTION OF 34 ATTACHED RESIDENTIAL UNITS AT 2828-2834 BROADWAY, CITY OF SAN DIEGO

<u>Description of Project</u>: Based on plans submitted to the ALUC by the City of San Diego, the project proposes the construction of 34 attached residential units in three stories over an underground parking garage on a property of 0.36 acres. The application was deemed complete by ALUC staff on August 15, 2016.

Noise Contours: The proposed project is located within the 60-65 decibel Community Noise Equivalent Level (dB CNEL) noise contour. (See the attached map.) The ALUCP identifies residential uses located within the 60-65 dB CNEL noise contour as conditionally compatible with airport uses, provided that the residences are sound attenuated to 45 dB CNEL interior noise level.

<u>Airspace Protection Surfaces:</u> The maximum height of the proposed project structure will be 42 feet above ground level. The proposed project is located outside the SDIA Threshold Siting Surface (TSS). The proposed project is in compliance with the ALUCP airspace protection surfaces because the project sponsor has certified that notice of construction is not required to the Federal Aviation Administration (FAA) because the project is located within an urbanized area, is substantially shielded by existing structures or natural terrain, and cannot reasonably have an adverse effect on air navigation.

Safety Zones: The proposed project is located outside all Safety Zones.

Overflight Notification Area: The proposed project is located within the overflight notification area. The ALUCP requires that an overflight notification for new residential land uses be recorded with the County Recorder or other alternative method as approved by the ALUC.

Interests Disclosure: The property is owned by Metropolitan/SDPB Broadway LLC of San Diego, whose manager is disclosed as Bennet Greenwald and project contact is Mike Donovan. The architect is DeBartolo + Rimanic Design Studio of San Diego. The civil engineer is K & S Engineering Inc. of San Diego.

#### Page 2 of 2

The landscape architect is McCullough Landscape Architecture of San Diego. The surveyor is Spears & Associates Inc. of San Marcos.

<u>Recommendation</u>: Based on review of the materials submitted in connection with the proposed project and the policies in the SDIA ALUCP, staff recommends that the ALUC make the determination that the project is conditionally consistent with the SDIA ALUCP.

<u>Conditions:</u> 1) Sound attenuation to an interior noise level of 45 dB CNEL. 2) Recordation of an overflight notification with the County Recorder or other alternative method as approved by the ALUC.

### 2828-2834 Broadway





60-65 dB CNEL

65-70 dB CNEL

70-75 dB CNEL

75+ dB CNEL

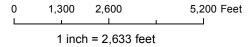


Image courtesy of USGS © 2016 Microsoft Corporation

#### RESOLUTION NO. 2016-0013 ALUC

A RESOLUTION OF THE AIRPORT LAND USE COMMISSION FOR SAN DIEGO COUNTY MAKING A DETERMINATION THAT THE PROPOSED PROJECT: CONSTRUCTION OF 34 ATTACHED RESIDENTIAL UNITS AT 2828-2834 BROADWAY, CITY OF SAN DIEGO, IS CONDITIONALLY CONSISTENT WITH THE SAN DIEGO INTERNATIONAL AIRPORT - AIRPORT LAND USE COMPATIBILITY PLAN

WHEREAS, the Board of the San Diego County Regional Airport Authority, acting in its capacity as the Airport Land Use Commission (ALUC) for San Diego County, pursuant to §21670.3 of the California Public Utilities Code, was requested by the City of San Diego to determine the consistency of a proposed project: Construction of 34 Attached Residential Units at 2828-2834 Broadway, City of San Diego, which is located within the Airport Influence Area (AIA) for the San Diego International Airport (SDIA) Airport Land Use Compatibility Plan (ALUCP), adopted and amended in 2014; and

WHEREAS, the plans submitted to the ALUC for the proposed project indicate that it would involve the construction of 34 attached residential units; and

WHEREAS, the proposed project would be located within the 60-65 decibel (dB) Community Noise Equivalent Level (CNEL) noise contour, and the ALUCP identifies residential uses located within the 60-65 dB CNEL noise contour as compatible with airport uses, provided that the residences are sound attenuated to 45 dB CNEL interior noise level; and

WHEREAS, the proposed project is located outside the SDIA Threshold Siting Surface (TSS) height restrictions and is in compliance with the ALUCP airspace protection surfaces because the project sponsor has certified that notice of construction is not required to the Federal Aviation Administration (FAA); and

WHEREAS, the proposed project is located outside all Safety Zones; and

WHEREAS, the proposed project is located within the overflight notification area, and the ALUCP requires recordation of an overflight notification with the County Recorder for new residential land uses or other alternative method as approved by the ALUC; and

WHEREAS, the ALUC has considered the information provided by staff, including information in the staff report and other relevant material regarding the project; and

WHEREAS, the ALUC has provided an opportunity for the City of San Diego and interested members of the public to present information regarding this matter.

NOW, THEREFORE, BE IT RESOLVED that the ALUC determines that the proposed project: Construction of 34 Attached Residential Units at 2828-2834 Broadway, City of San Diego, is conditionally consistent with the SDIA ALUCP, which was adopted in and amended in 2014, based upon the following facts and findings:

- (1) The proposed project involves the construction of 34 attached residential units.
- (2) The proposed project is located within the 60-65 dB CNEL noise contour. The ALUCP identifies residential uses located within the 60-65 dB CNEL noise contour as compatible with airport uses, provided that the residences are sound attenuated to 45 dB CNEL interior noise level. Therefore, as a condition of project approval, the residences must be sound attenuated to 45 dB CNEL interior noise level.
- (3) The proposed project is located outside the TSS. The proposed project is in compliance with the ALUCP airspace protection surfaces because the project sponsor has certified that notice of construction is not required to the FAA because the project is located within an urbanized area, is substantially shielded by existing structures or natural terrain, and cannot reasonably have an adverse effect on air navigation.
- (4) The proposed project is located outside all Safety Zones.
- (5) The proposed project is located within the overflight notification area. The ALUCP requires recordation of an overflight notification with the County Recorder for new residential land uses or other alternative method as approved by the ALUC. Therefore, as a condition of project approval, an overflight notification shall be recorded with the County Recorder or other alternative method as approved by the ALUC.
- (6) Therefore, if the proposed project contains the above-required conditions, the proposed project would be consistent with the SDIA ALUCP.

Resolution No. 2016-0013 ALUC Page 3 of 3

GENERAL COUNSEL

BE IT FURTHER RESOLVED that the ALUC finds this determination is not a "project" as defined by the California Environmental Quality Act (CEQA), Cal. Pub. Res. Code §21065, and is not a "development" as defined by the California Coastal Act, Cal. Pub. Res. Code §30106.

PASSED, ADOPTED AND APPROVED by the ALUC for San Diego County at a regular meeting this 15<sup>th</sup> day of September, 2016, by the following vote:

AYES:	Commissioners:	
NOES:	Commissioners:	
ABSENT:	Commissioners:	
		ATTEST:
		TONY R. RUSSELL DIRECTOR, CORPORATE & INFORMATION GOVERNANCE / AUTHORITY CLERK
APPROVE	D AS TO FORM:	
AMY GON	ZALEZ	

# CONSISTENCY DETERMINATION SAN DIEGO INTERNATIONAL AIRPORT (SDIA) AIRPORT LAND USE COMPATIBILITY PLAN (ALUCP) September 15, 2016

Item # 4

Resolution # 2016-0014 ALUC

Recommendation: Conditionally Consistent

# CONSTRUCTION OF A DETACHED RESIDENTIAL UNIT AT 4925 SARATOGA AVENUE, CITY OF SAN DIEGO

<u>Description of Project</u>: Based on plans submitted to the ALUC by the City of San Diego, the project proposes the construction of a detached residential unit of two stories over a 4-car, ground-level parking garage on a property of 3,500 square feet with an existing detached residential unit. The application was deemed complete by ALUC staff on August 15, 2016.

Noise Contours: The proposed project is located within the 60-65 decibel Community Noise Equivalent Level (dB CNEL) noise contour. (See the attached map.) The ALUCP identifies residential uses located within the 60-65 dB CNEL noise contour as conditionally compatible with airport uses, provided that the residences are sound attenuated to 45 dB CNEL interior noise level.

<u>Airspace Protection Surfaces:</u> The height of the proposed project structure will be 30 feet above ground level. The proposed project is located outside the SDIA Threshold Siting Surface (TSS). The proposed project is in compliance with the ALUCP airspace protection surfaces because the project sponsor has certified that notice of construction is not required to the Federal Aviation Administration (FAA) because the project is located within an urbanized area, is substantially shielded by existing structures or natural terrain, and cannot reasonably have an adverse effect on air navigation.

<u>Safety Zones:</u> The proposed project is located outside all Safety Zones.

Overflight Notification Area: The proposed project is located within the overflight notification area. The ALUCP requires that an overflight notification for new residential land uses be recorded with the County Recorder or other alternative method as approved by the ALUC.

<u>Interests Disclosure:</u> The property is owned by Todd Schak of San Diego. The architect is Frontis Studio of San Diego. The civil engineer and surveyor is San Diego Land Surveying & Engineering of San Diego.

#### Page 2 of 2

<u>Recommendation</u>: Based on review of the materials submitted in connection with the proposed project and the policies in the SDIA ALUCP, staff recommends that the ALUC make the determination that the project is conditionally consistent with the SDIA ALUCP.

<u>Conditions:</u> 1) Sound attenuation to an interior noise level of 45 dB CNEL. 2) Recordation of an overflight notification with the County Recorder or other alternative method as approved by the ALUC.

## 4925 Saratoga Avenue





60-65 dB CNEL

65-70 dB CNEL

70-75 dB CNEL

75+ dB CNEL

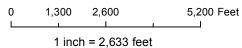


Image courtesy of USGS © 2016 Microsoft Corporation

#### RESOLUTION NO. 2016-0014 ALUC

A RESOLUTION OF THE AIRPORT LAND USE COMMISSION FOR SAN DIEGO COUNTY MAKING A DETERMINATION THAT THE PROPOSED PROJECT: CONSTRUCTION OF A DETACHED RESIDENTIAL UNIT AT 4925 SARATOGA AVENUE, CITY OF SAN DIEGO, IS CONDITIONALLY CONSISTENT WITH THE SAN DIEGO INTERNATIONAL AIRPORT - AIRPORT LAND USE COMPATIBILITY PLAN

WHEREAS, the Board of the San Diego County Regional Airport Authority, acting in its capacity as the Airport Land Use Commission (ALUC) for San Diego County, pursuant to §21670.3 of the California Public Utilities Code, was requested by the City of San Diego to determine the consistency of a proposed project: Construction of a Detached Residential Unit at 4925 Saratoga Avenue, City of San Diego, which is located within the Airport Influence Area (AIA) for the San Diego International Airport (SDIA) Airport Land Use Compatibility Plan (ALUCP), adopted and amended in 2014; and

WHEREAS, the plans submitted to the ALUC for the proposed project indicate that it would involve the construction of a detached residential unit; and

WHEREAS, the proposed project would be located within the 60-65 decibel (dB) Community Noise Equivalent Level (CNEL) noise contour, and the ALUCP identifies residential uses located within the 60-65 dB CNEL noise contour as compatible with airport uses, provided that the residences are sound attenuated to 45 dB CNEL interior noise level; and

WHEREAS, the proposed project is located outside the SDIA Threshold Siting Surface (TSS) height restrictions and is in compliance with the ALUCP airspace protection surfaces because the project sponsor has certified that notice of construction is not required to the Federal Aviation Administration (FAA); and

WHEREAS, the proposed project is located outside all Safety Zones; and

WHEREAS, the proposed project is located within the overflight notification area, and the ALUCP requires recordation of an overflight notification with the County Recorder for new residential land uses or other alternative method as approved by the ALUC; and

WHEREAS, the ALUC has considered the information provided by staff, including information in the staff report and other relevant material regarding the project; and

WHEREAS, the ALUC has provided an opportunity for the City of San Diego and interested members of the public to present information regarding this matter.

NOW, THEREFORE, BE IT RESOLVED that the ALUC determines that the proposed project: Construction of a Detached Residential Unit at 4925 Saratoga Avenue, City of San Diego, is conditionally consistent with the SDIA ALUCP, which was adopted in and amended in 2014, based upon the following facts and findings:

- (1) The proposed project involves the construction of a detached residential unit.
- (2) The proposed project is located within the 60-65 dB CNEL noise contour. The ALUCP identifies residential uses located within the 60-65 dB CNEL noise contour as compatible with airport uses, provided that the residences are sound attenuated to 45 dB CNEL interior noise level. Therefore, as a condition of project approval, the residences must be sound attenuated to 45 dB CNEL interior noise level.
- (3) The proposed project is located outside the TSS. The proposed project is in compliance with the ALUCP airspace protection surfaces because the project sponsor has certified that notice of construction is not required to the FAA because the project is located within an urbanized area, is substantially shielded by existing structures or natural terrain, and cannot reasonably have an adverse effect on air navigation.
- (4) The proposed project is located outside all Safety Zones.
- (5) The proposed project is located within the overflight notification area. The ALUCP requires recordation of an overflight notification with the County Recorder for new residential land uses or other alternative method as approved by the ALUC. Therefore, as a condition of project approval, an overflight notification shall be recorded with the County Recorder or other alternative method as approved by the ALUC.
- (6) Therefore, if the proposed project contains the above-required conditions, the proposed project would be consistent with the SDIA ALUCP.

Resolution No. 2016-0014 ALUC Page 3 of 3

AMY GONZALEZ GENERAL COUNSEL

BE IT FURTHER RESOLVED that the ALUC finds this determination is not a "project" as defined by the California Environmental Quality Act (CEQA), Cal. Pub. Res. Code §21065, and is not a "development" as defined by the California Coastal Act, Cal. Pub. Res. Code §30106.


PASSED, ADOPTED AND APPROVED by the ALUC for San Diego County at a regular meeting this 15<sup>th</sup> day of September, 2016, by the following vote:

AYES:	Commissioners:	
NOES:	Commissioners:	
ABSENT:	Commissioners:	
		ATTEST:
		TONY R. RUSSELL DIRECTOR, CORPORATE &
		INFORMATION GOVERNANCE / AUTHORITY CLERK
4.000.00	D 40 TO FORM	
APPROVE	D AS TO FORM:	

# AIRPORT LAND USE COMMISSION

# Status Update on Airport Land Use Compatibility Plans

September 15, 2016



# **NAS North Island ALUCP**

- August 4: Meeting with Hotel del Coronado
- August 10 & September \_\_: Meetings with City of Coronado staff
- August 24: Working group meeting on noise compatibility factor
- August 31: Public information meeting



# Rural Airport ALUCPs



August 19: Conference call with technical consultant to refine draft policies



Questions?