
# SDIA Transit Plan: Existing Conditions Analysis





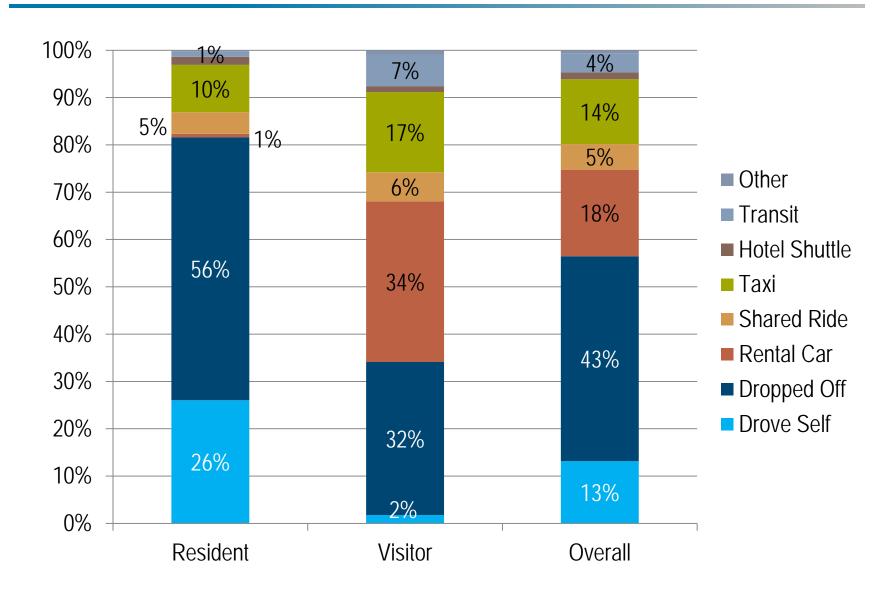
### **High Level Themes**

- Access: Private vehicle is main access mode, but there is market potential for increased transit/shared-vehicle access
- Parking: SAN has fewer spaces/1000 boardings than most peers, but there are always some open spaces at today's supplies/pricing
- Spatial patterns: A large share of passengers come from homes or hotels within a short ride of the Airport; I-5 north and south corridors are also key
- Transit/van mode share of 9% is consistent with peers
- Stakeholder reflections:
  - Existing transit services could be better, more welcoming, easier to use, and more efficient
  - Mixed feedback on Flyaway/Remote Terminal potential





### Most Passengers Access SAN by Private Vehicle



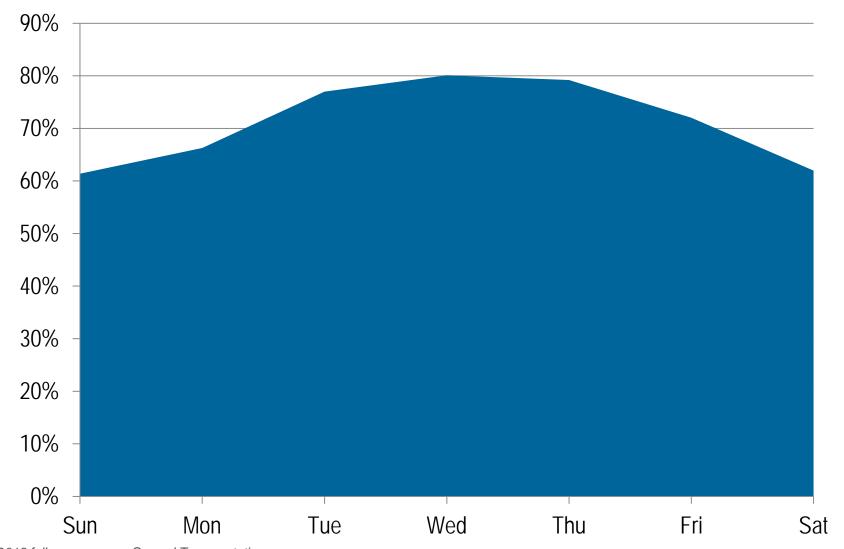


#### **Transit Access**

Two-thirds of 992 passengers transfer, half of those transferring do so from the Trolley system



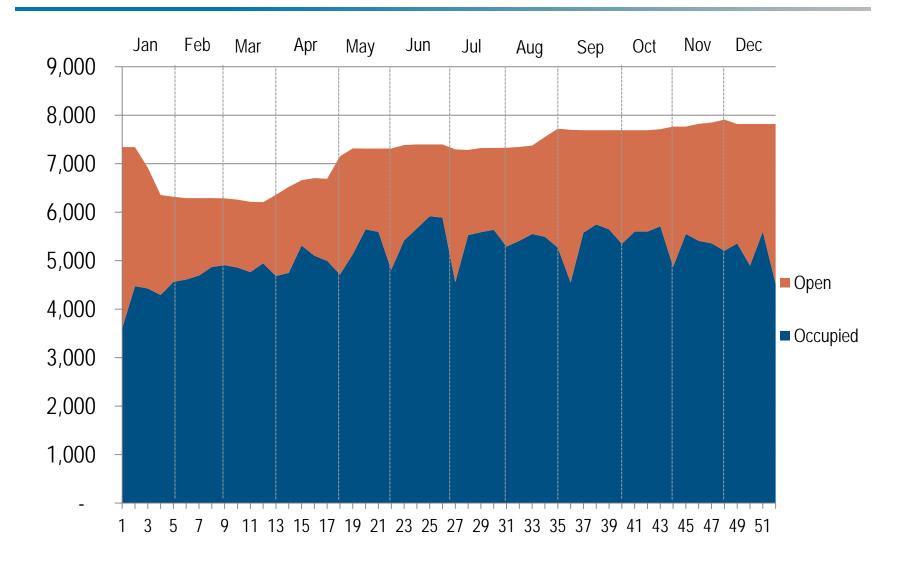
## Parking Occupancy: Day of Week




2013 full year; source: Ground Transportation



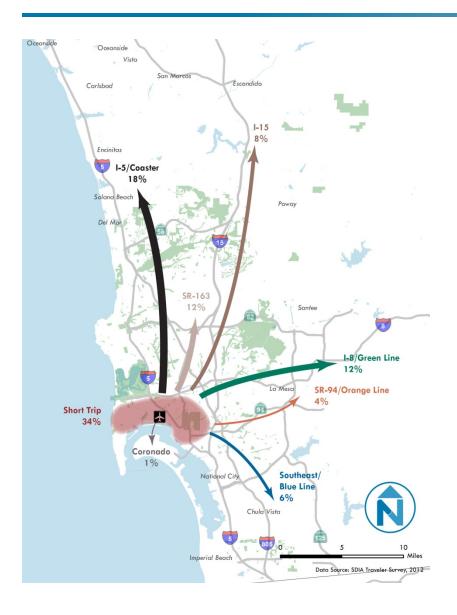
### Parking Occupancy: Week of Year







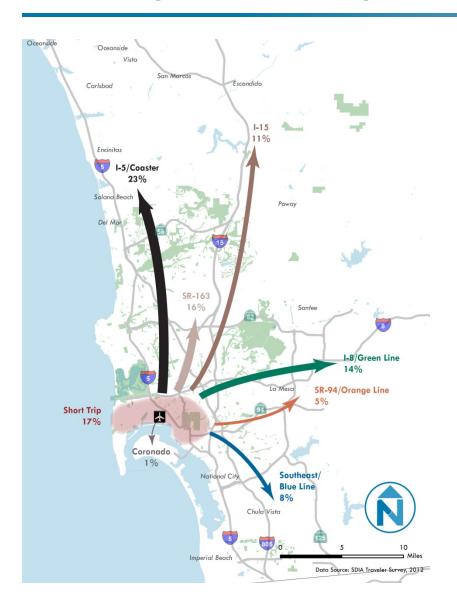
#### **Overall Travel Patterns**



- More than 1/3 of trips
  within a short ride of airport
- Corridors with existing trolley service account for 20% of passenger home/hotel locations



### Passengers Residing in San Diego Area



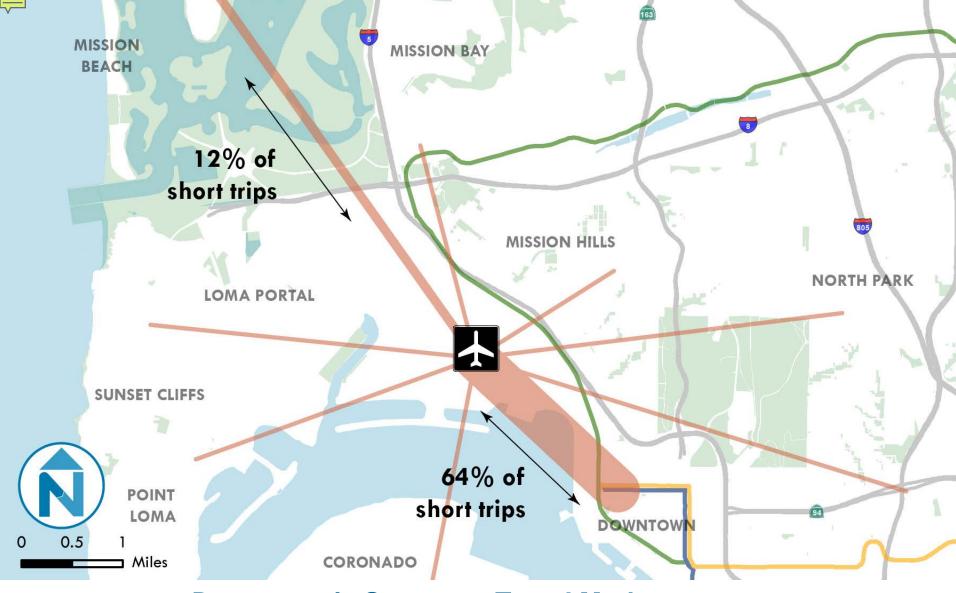
- I-5 north corridor is biggest single market
- COASTER and Mid-Coast improvements could tap this market more fully
- All other markets 5-16%
  of home locations each



### Passengers Visiting San Diego Area

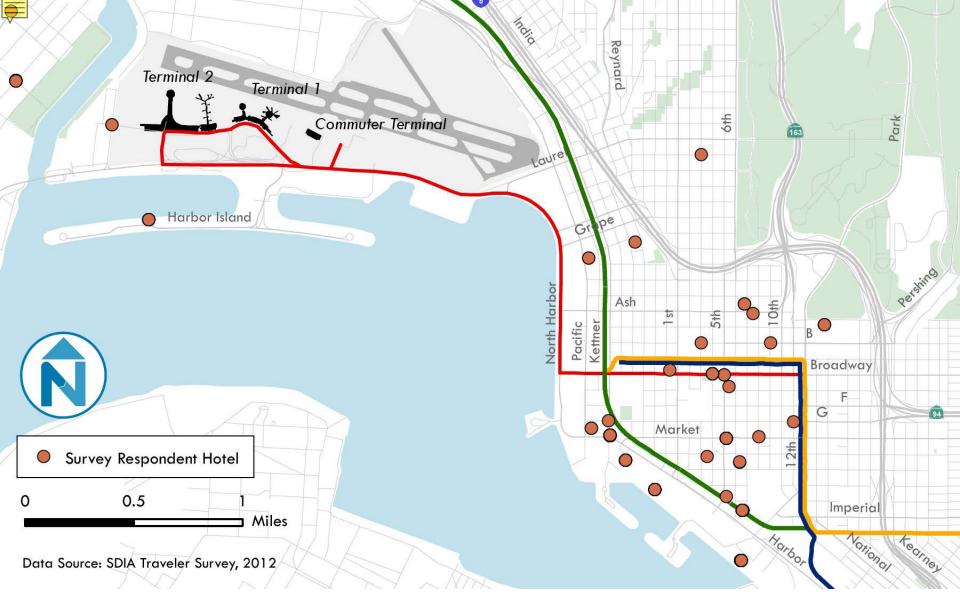


- Lodging heavily concentrated near Airport
- Hotel locations highly concentrated within this area
- Biggest shares of reported lodging locations outside the "short trip" zone: I-5 north and I-8 corridors
- Short trips account for nearly 80% of passenger trips.



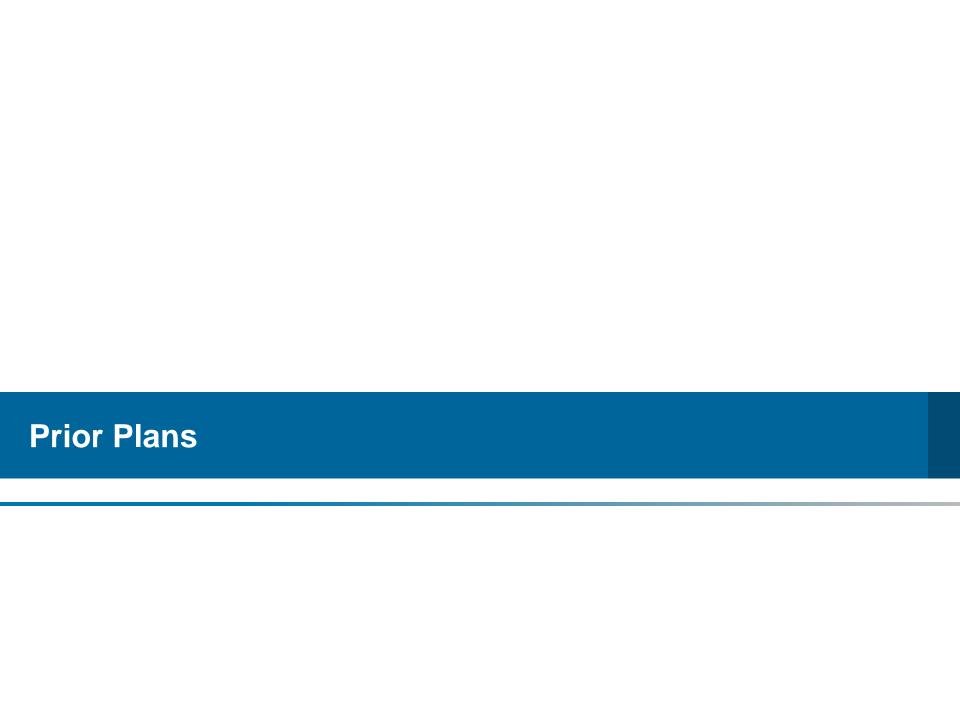
### **Downtown is Strongest Travel Market**

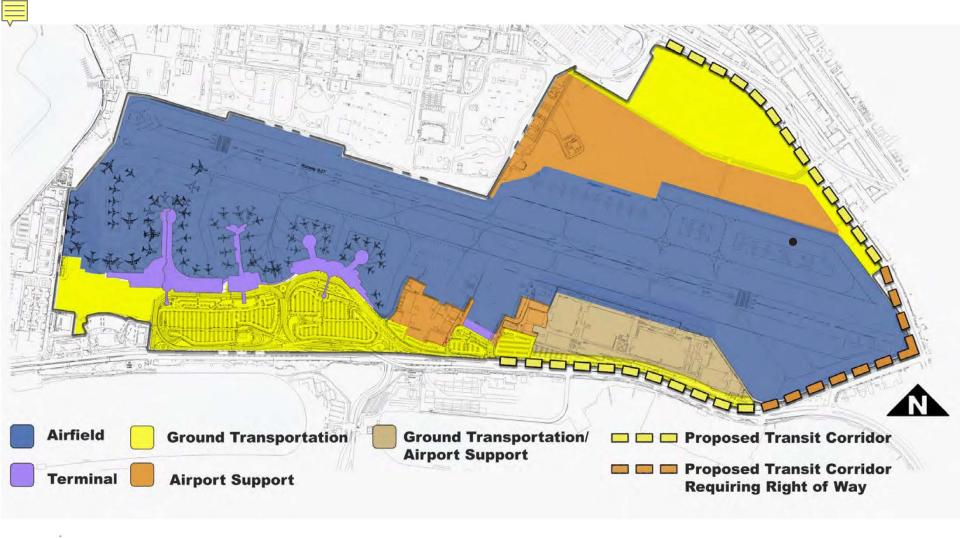
Biggest opportunities are for enhanced downtown and Mission Beach services!



#### **Reported Hotel Locations**

Concentrations near the Convention Center/along Harbor (currently requires a transfer)





#### 2008 Master Plan: Transit Corridor

Envisioned transit corridor running from new rental car facility/transit center on north side of airport to terminal area



## North County/I-5 Corridor Plans

#### Mid-Coast Trolley

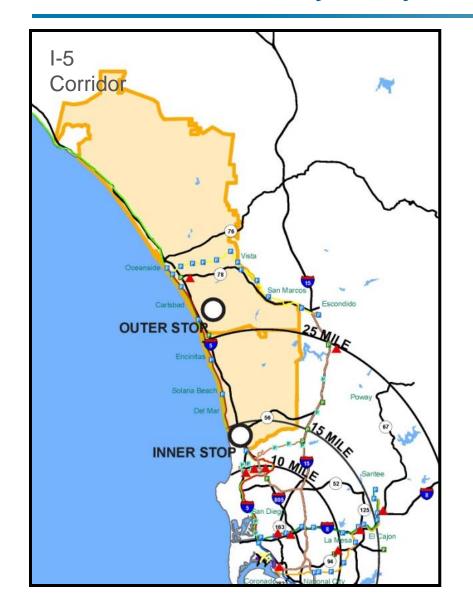


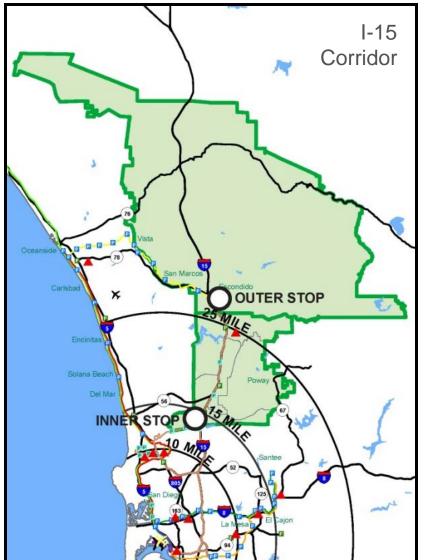
#### **COASTER Service Expansion**

Year	Peak Service	Off-Peak Service
Current	~Every 45 minutes (peak direction)	~Every 120 minutes
2018 (Proposed)	Every 20 minutes (both directions)	No Change
2030 (Proposed)	Every 20 minutes (both directions)	Every 60 minutes



## Transit Plan II: Flyaway Service Initial Concept





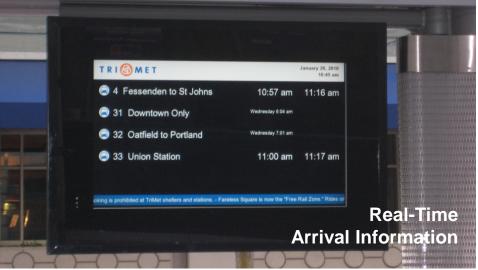


### **Stakeholder Input**



### Better Marketing and Passenger Information











### Regional Bus Service

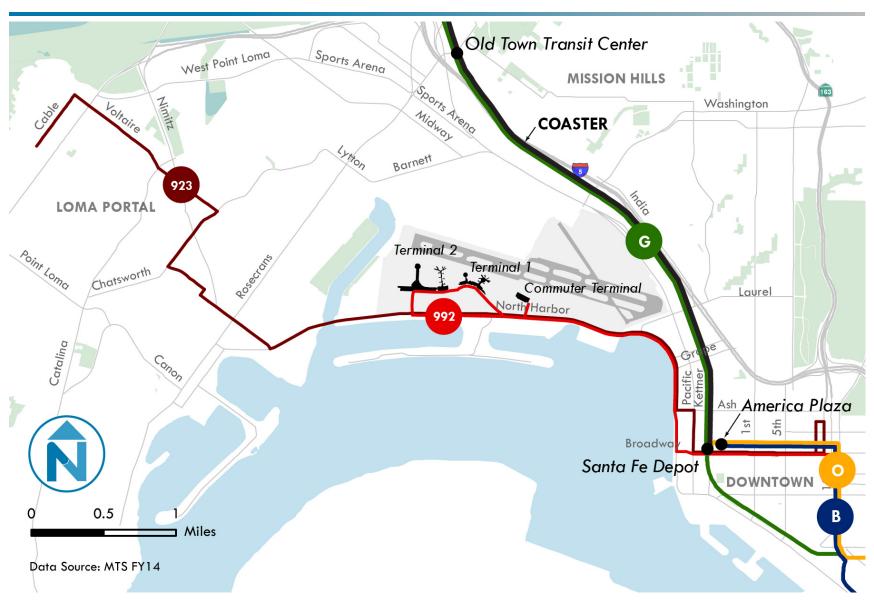


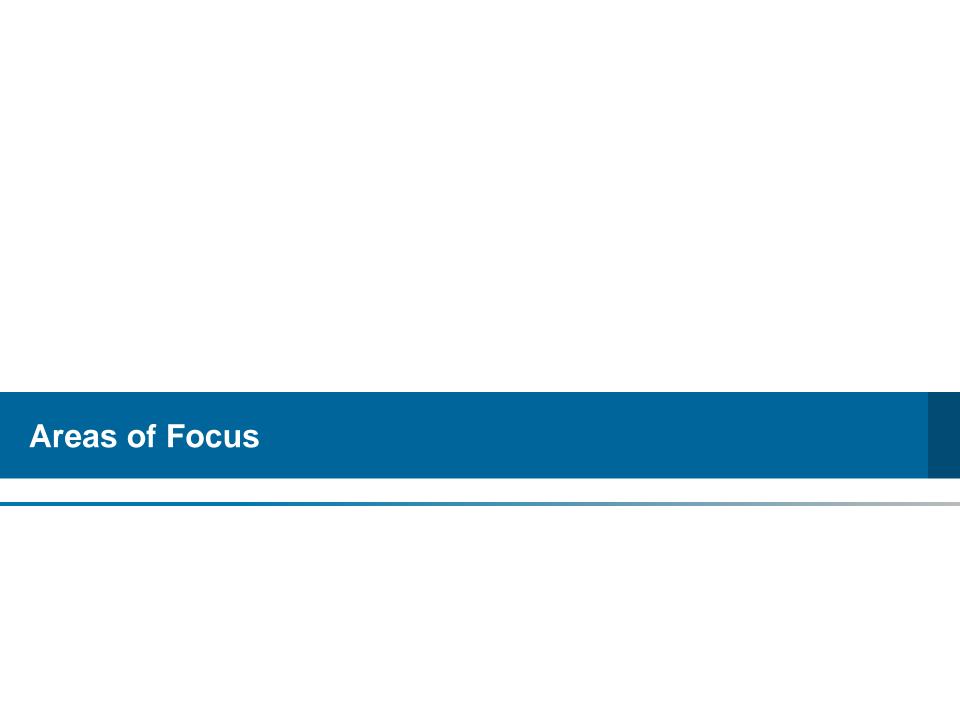
Sources: KCET and KPBS

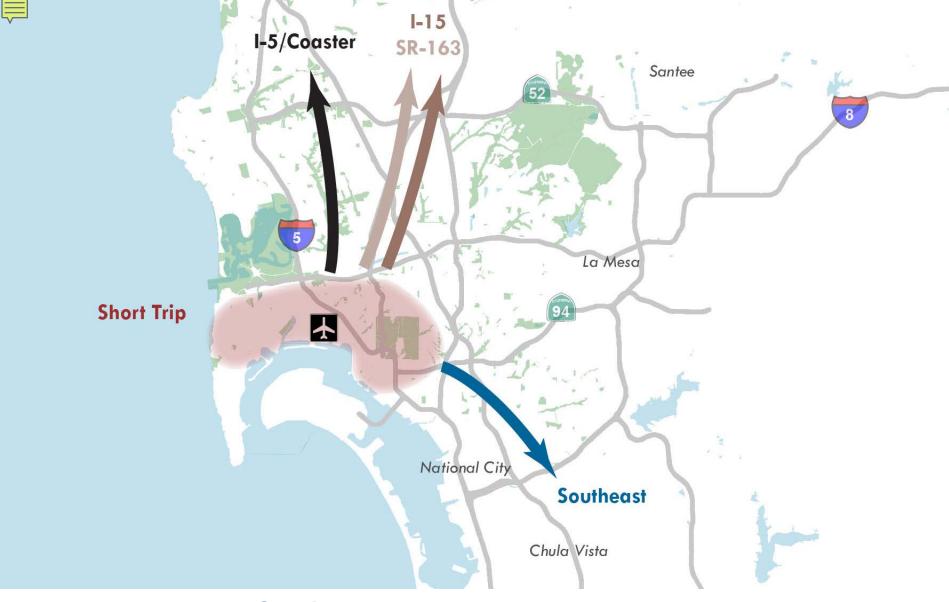
- Some stakeholders see potential in Flyaway service
- Early SD Rapid
  success is instructive –
  people will use a high
  amenity branded bus
- Some concern about cost and viability, but open to pilot



# Connection to High-Capacity Transit

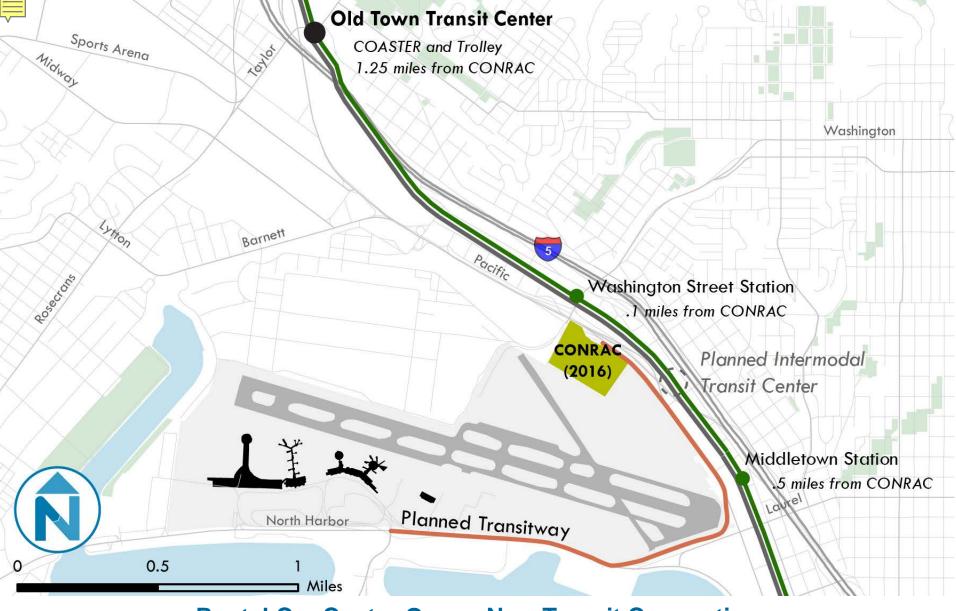






### **Key Corridors**

The Short Trip and I-5 markets are the largest for visitors and residents respectively.



#### **Rental Car Center Opens New Transit Connections**

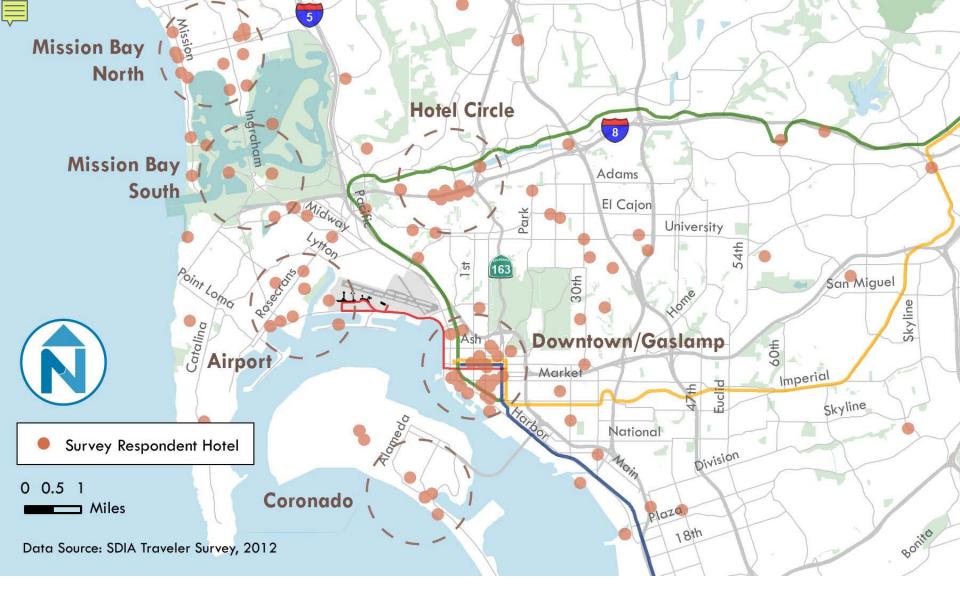
Proximity to existing stations, planned transit way could create efficient connections between high-capacity lines and terminals





### I-5 Corridor: Flyaway Service

Given the size of the I-5-corridor market, it could be the one to use for a flyaway service pilot but these trips may also be served by Coaster



#### **Hotel Clusters: One-Seat Rides?**

Given higher propensity to take transit among visitors, hotel clusters could be point of focus for enhanced transit service. Tidelands shuttle may have funding opportunity available.

# Thank You!



**Bonnie Nelson** 

bnelson@nelsonnygaard.com